

	REVISIONS										
NO.	DESCRIPTION	DATE	BY	CHK BY							
1	Updated GIS per field work	12/5/2023	NL	NP							
2	Updated GIS per revisions	12/27/23	JM	NP							
3											
1											





TIY OF VENINOR

Manhole

24" DIP

24" HDPE

30" DIP

36" DIP

48" DIP

Unknown

Parcel

Municipal
Boundary

Legend

ATLANTIC OCEAN

DETAIL SHEET 1 Storm Sewer System Margate City

Atlantic County 11/17/2020 New Jersey Scale 1:50

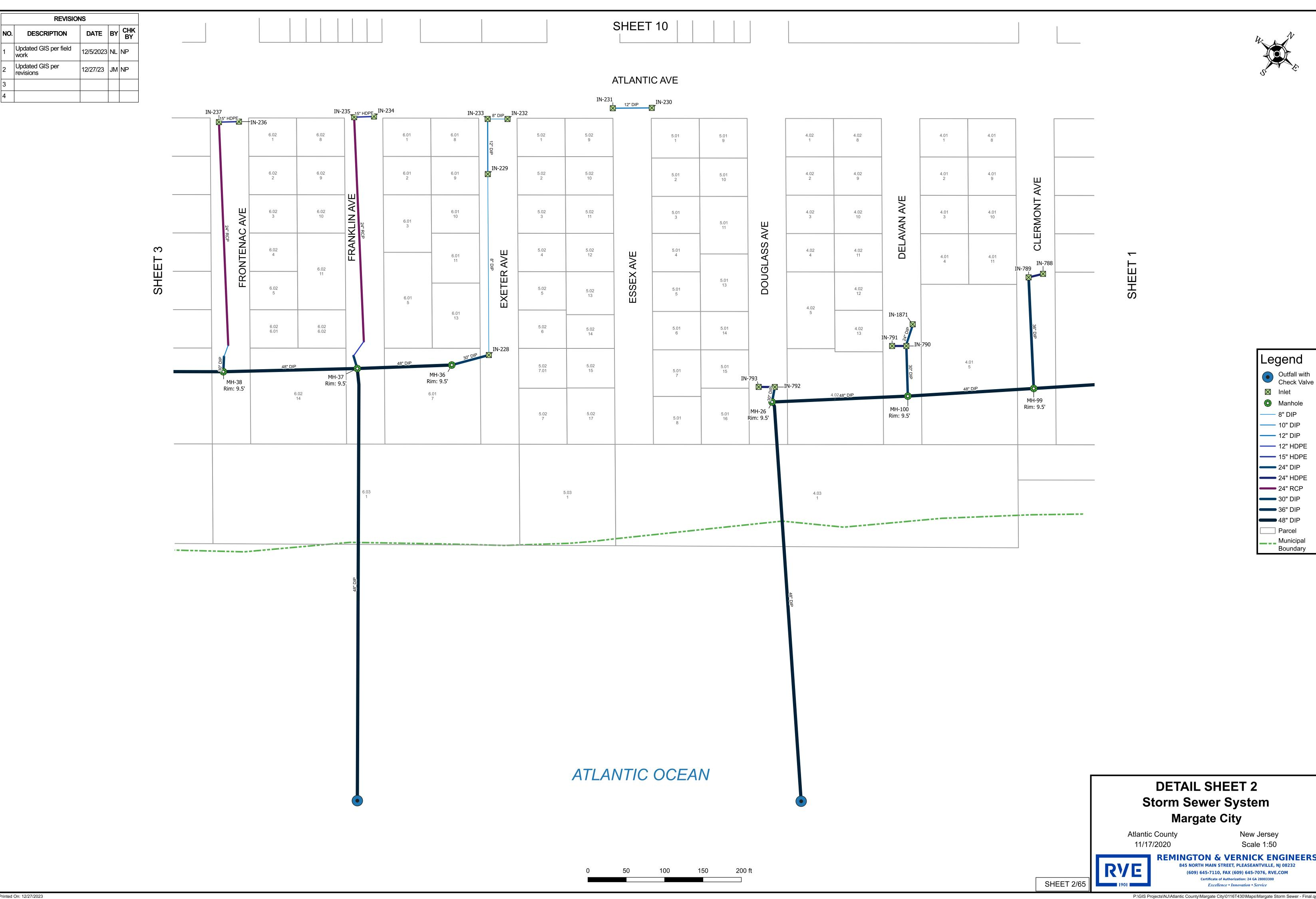


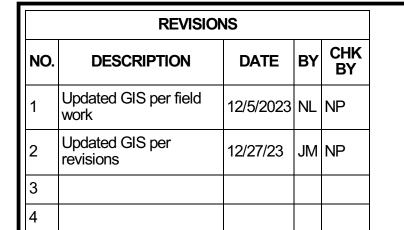
REMINGTON & VERNICK ENGINEERS
845 NORTH MAIN STREET, PLEASEANTVILLE, NJ 08232
(609) 645-7110, FAX (609) 645-7076, RVE.COM

Certificate of Authorization: 24 GA 28003300

Excellence • Innovation • Service

P:\GIS Projects\NJ\Atlantic County\Margate City\0116T430\Maps\Margate Storm Sewer - Final.qgz









Manhole

6" DIP

6" HDPE

10" DIP

12" HDPE

15" HDPE

24" HDPE

24" RCP

30" DIP

Legend

Parcel
Municipal

Boundary

ATLANTIC OCEAN

DETAIL SHEET 3 Storm Sewer System Margate City

Atlantic County 11/17/2020

New Jersey Scale 1:50





Outfall with Check Valve

Manhole

__ Parcel

Municipal Boundary



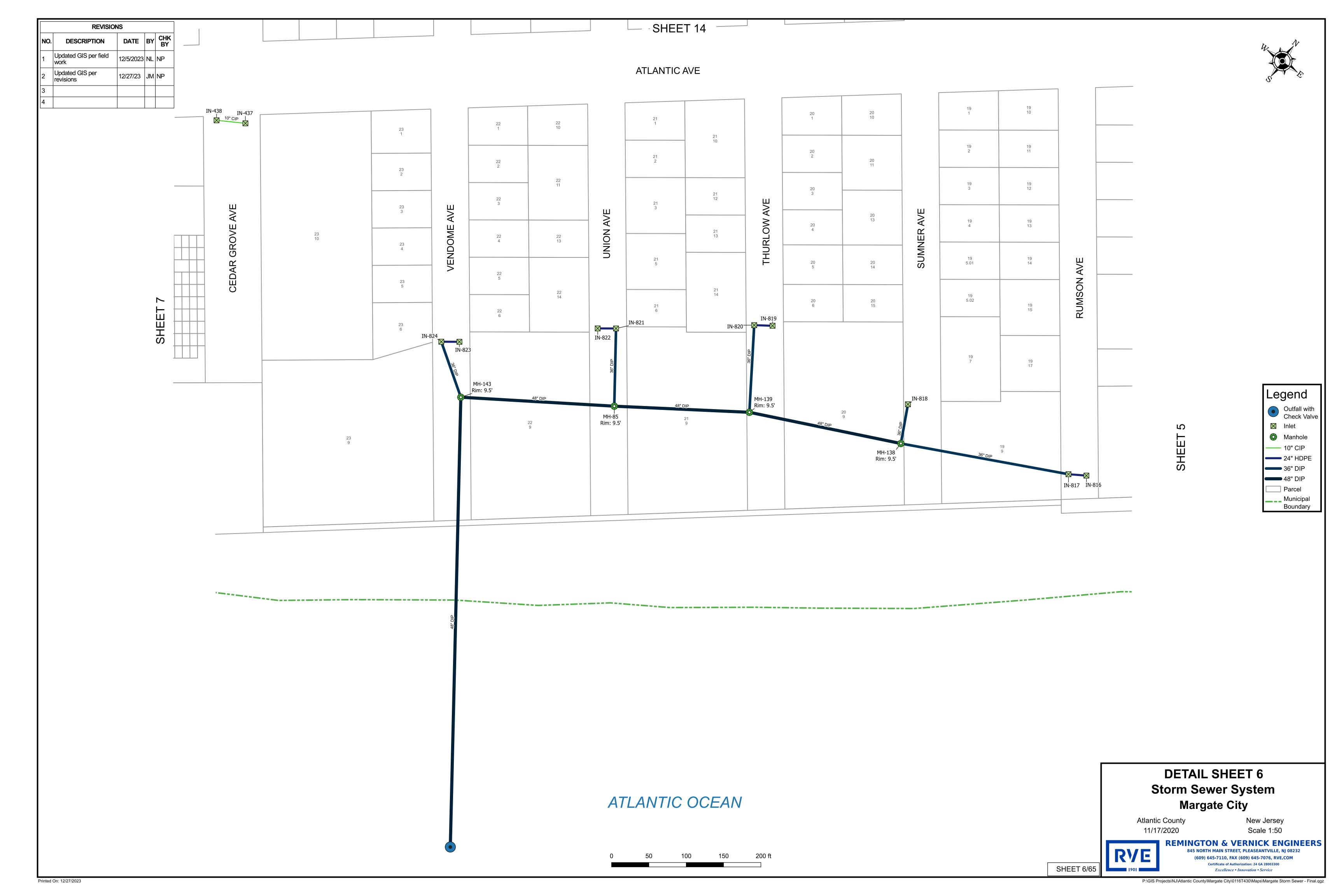
DETAIL SHEET 4 Storm Sewer System Margate City

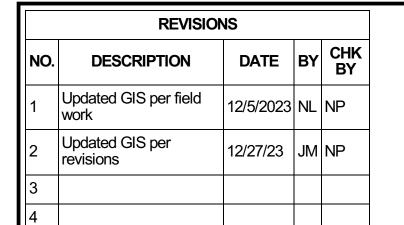
Atlantic County 11/17/2020

New Jersey Scale 1:50

REMINGTON & VERNICK ENGINEERS







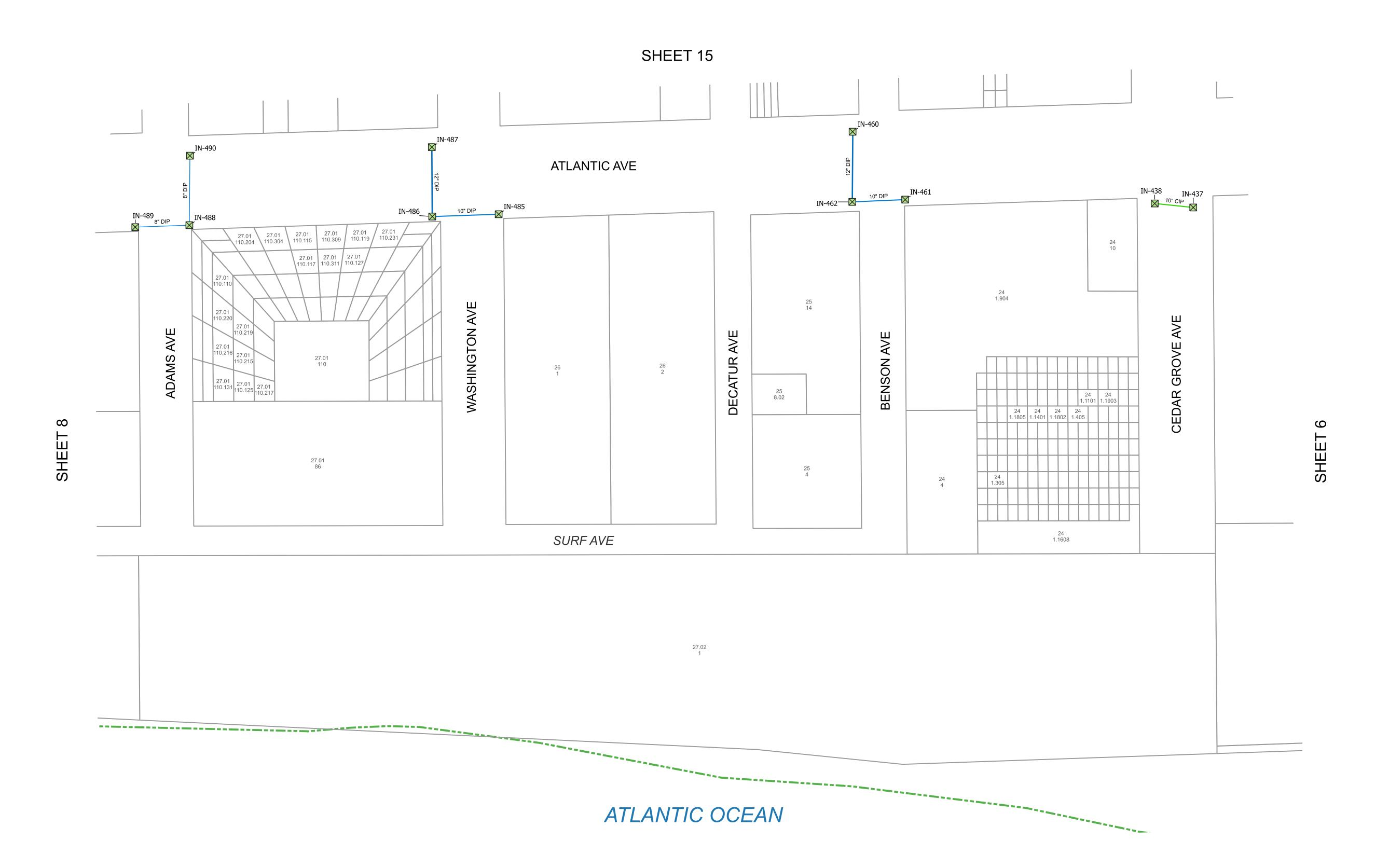


Manhole

Parcel
Municipal

Boundary

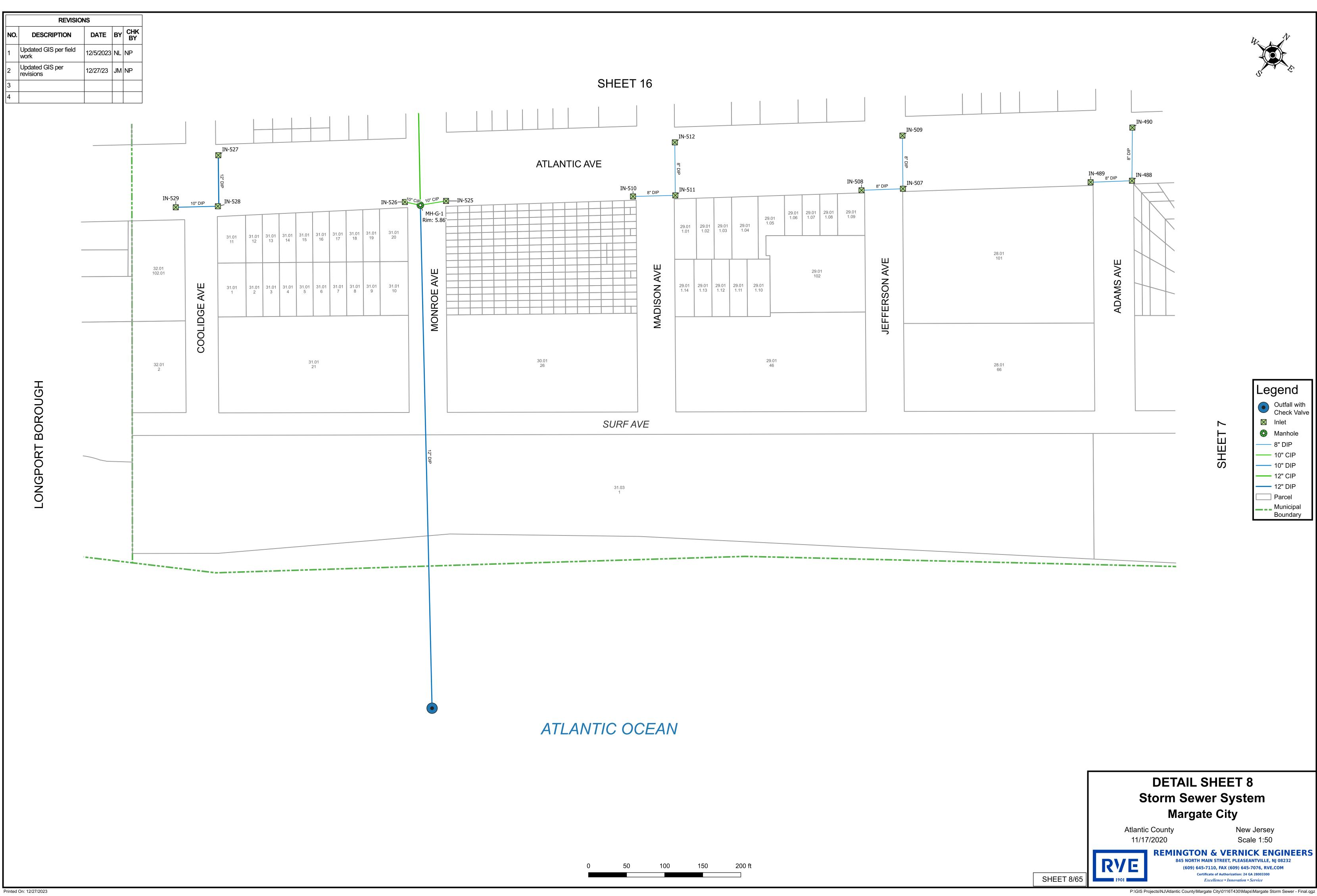
Inlet

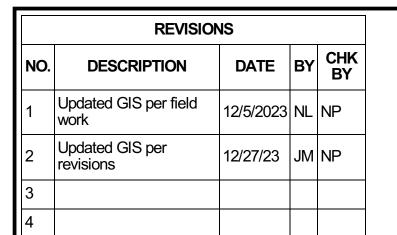


DETAIL SHEET 7 Storm Sewer System Margate City

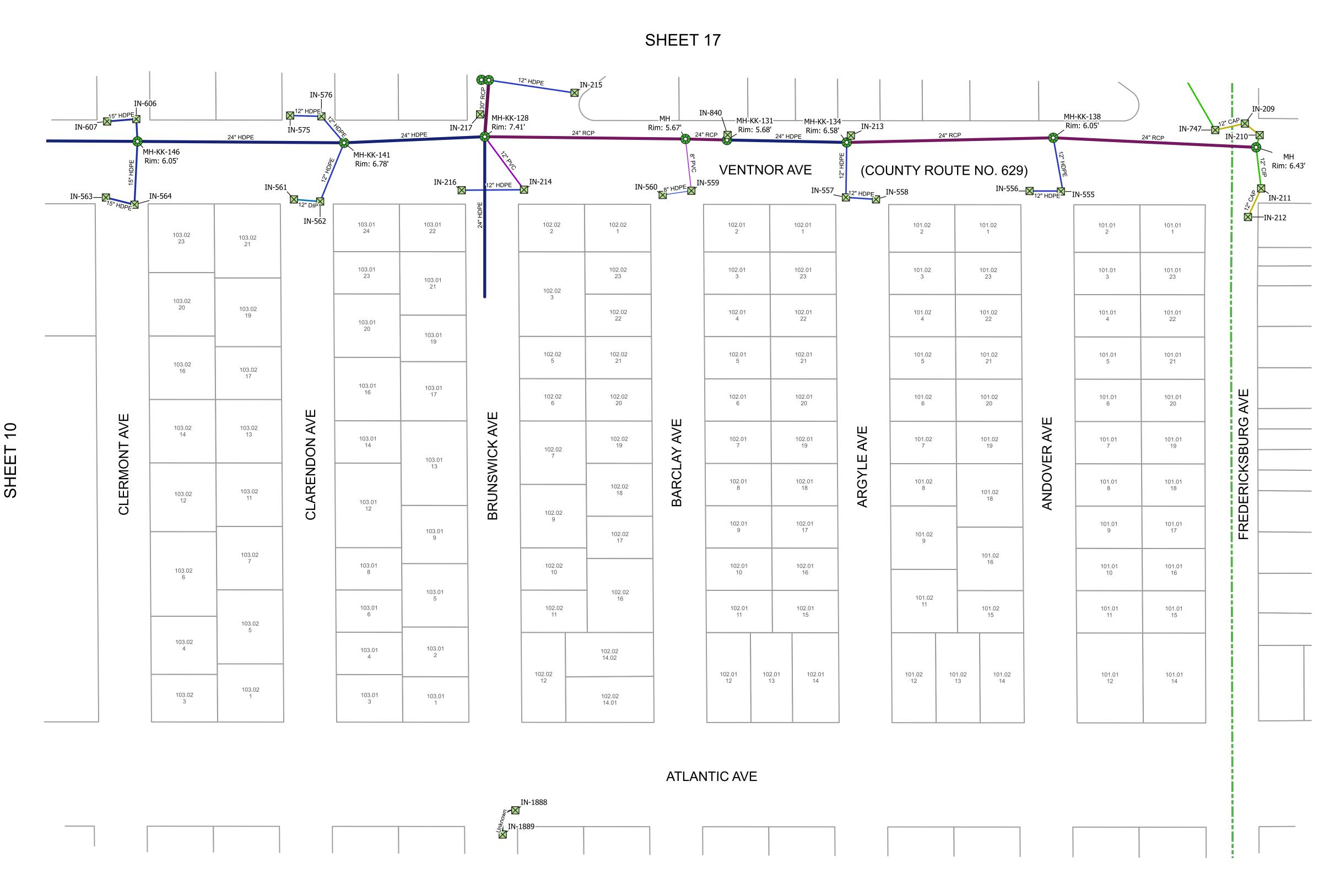
Atlantic County 11/17/2020 New Jersey Scale 1:50












CITY OF VENTNOR



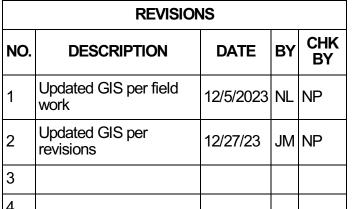
SHEET 1

200 ft

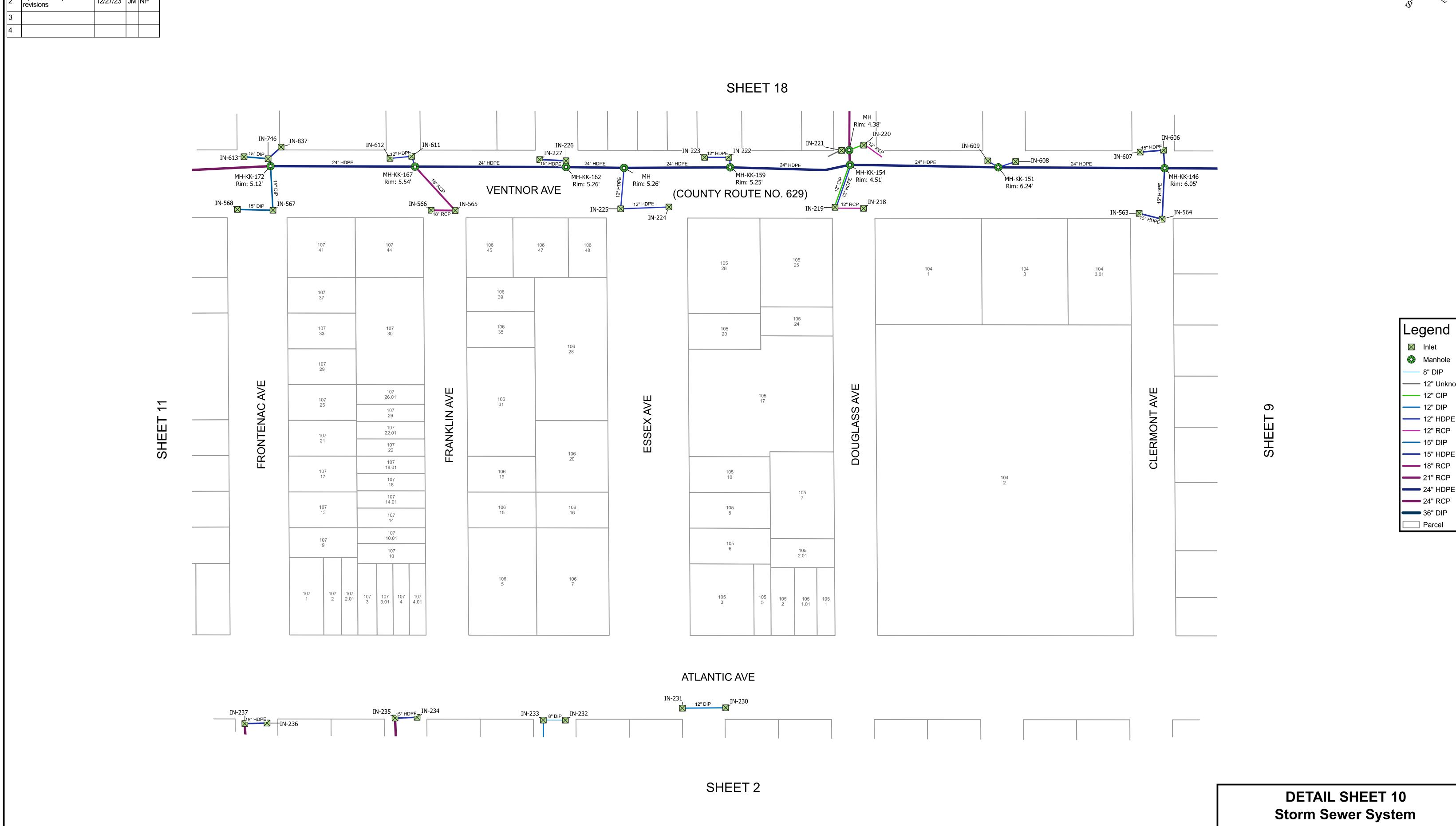
DETAIL SHEET 9 Storm Sewer System Margate City

Atlantic County 11/17/2020 New Jersey Scale 1:50









200 ft

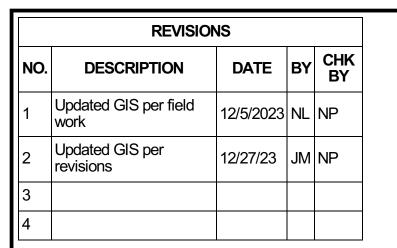
Margate City

Atlantic County 11/17/2020

New Jersey Scale 1:50



SHEET 10/65





Manhole

--- 12" HDPE

— 12" RCP

— 15" HDPE

24" HDPE 24" RCP

Parcel



200 ft

RVE

DETAIL SHEET 11
Storm Sewer System
Margate City

Atlantic County 11/17/2020 New Jersey Scale 1:50

845 NORTH MAIN STREET, PLEASEANTVILLE, NJ 08232
(609) 645-7110, FAX (609) 645-7076, RVE.COM



Manhole

---- 6" DIP

---- 6" HDPE

— 6" TCP

---- 10" DIP

---- 10" HDPE

—— 12" RCP

—— 15" ADS

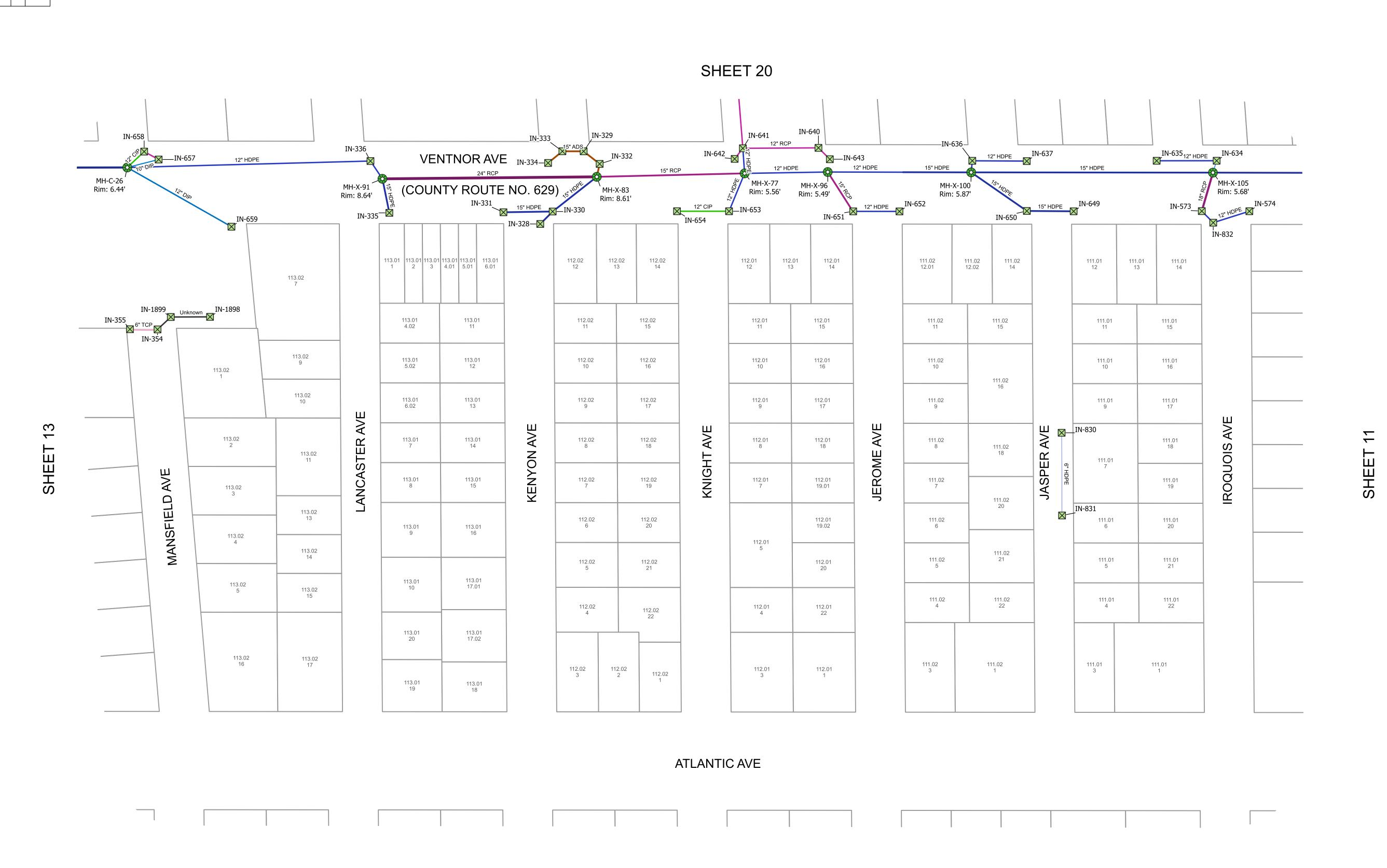
---- 15" HDPE

—— 15" RCP

— Unknown

Parcel

Inlet



DETAIL SHEET 12
Storm Sewer System
Margate City

Atlantic County 11/17/2020

New Jersey Scale 1:50



REMINGTON & VERNICK ENGINEERS

845 NORTH MAIN STREET, PLEASEANTVILLE, NJ 08232

(609) 645-7110, FAX (609) 645-7076, RVE.COM

SHEET 4

REVISIONS										
NO.	DESCRIPTION	BY	CHK BY							
1	Updated GIS per field work	12/5/2023	NL	NP						
2	Updated GIS per revisions	12/27/23	JM	NP						
3										
4										



Manhole

- 6" DIP

--- 6" PVC

— 6" TCP

— 8" DIP

— 10" CIP — 10" DIP

---- 10" HDPE

—— 10" RCP

— 12" ACP

— 12" CIP

---- 12" HDPE

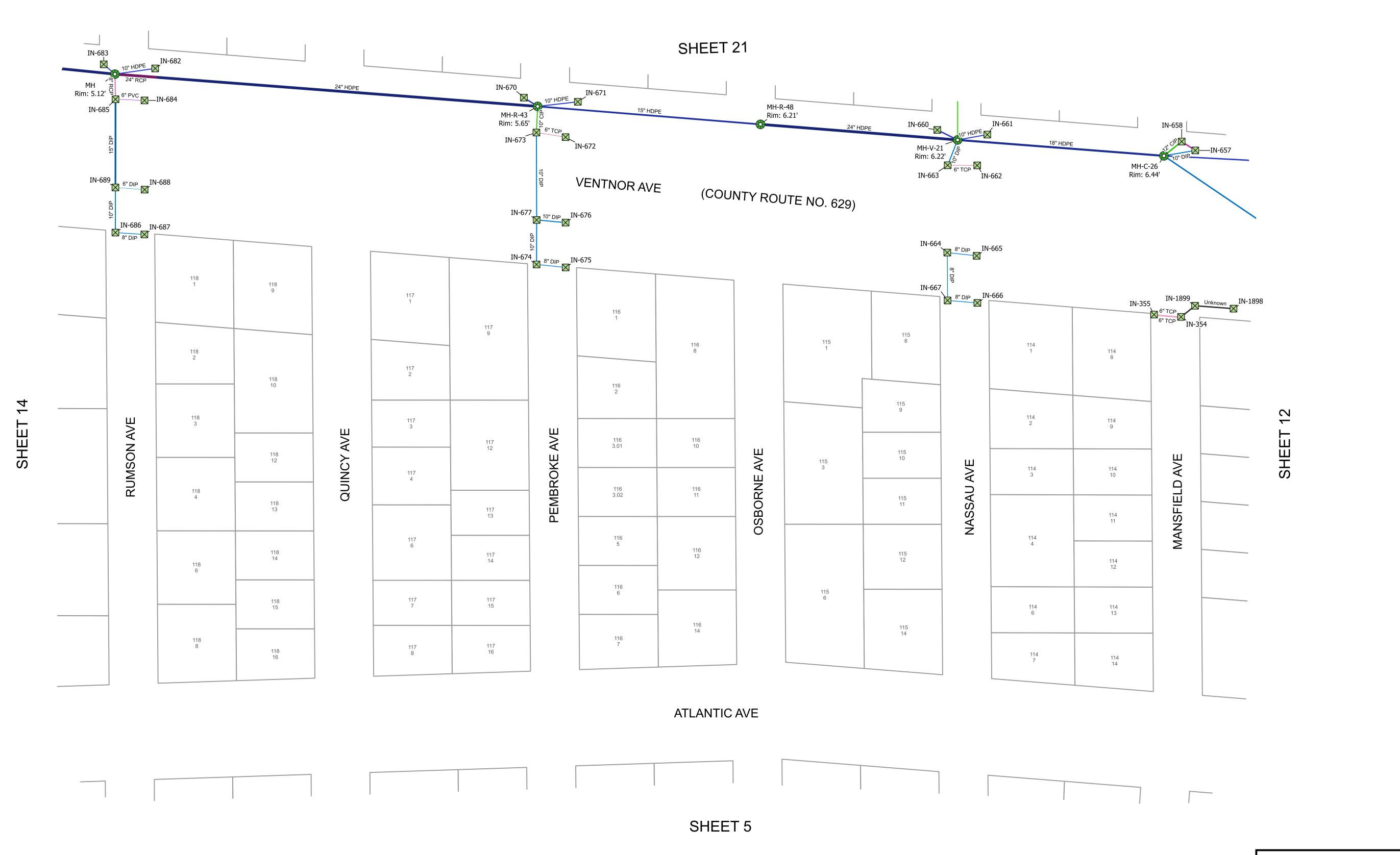
— 12" RCP

—— 15" DIP

— Unknown

__ Parcel

Inlet

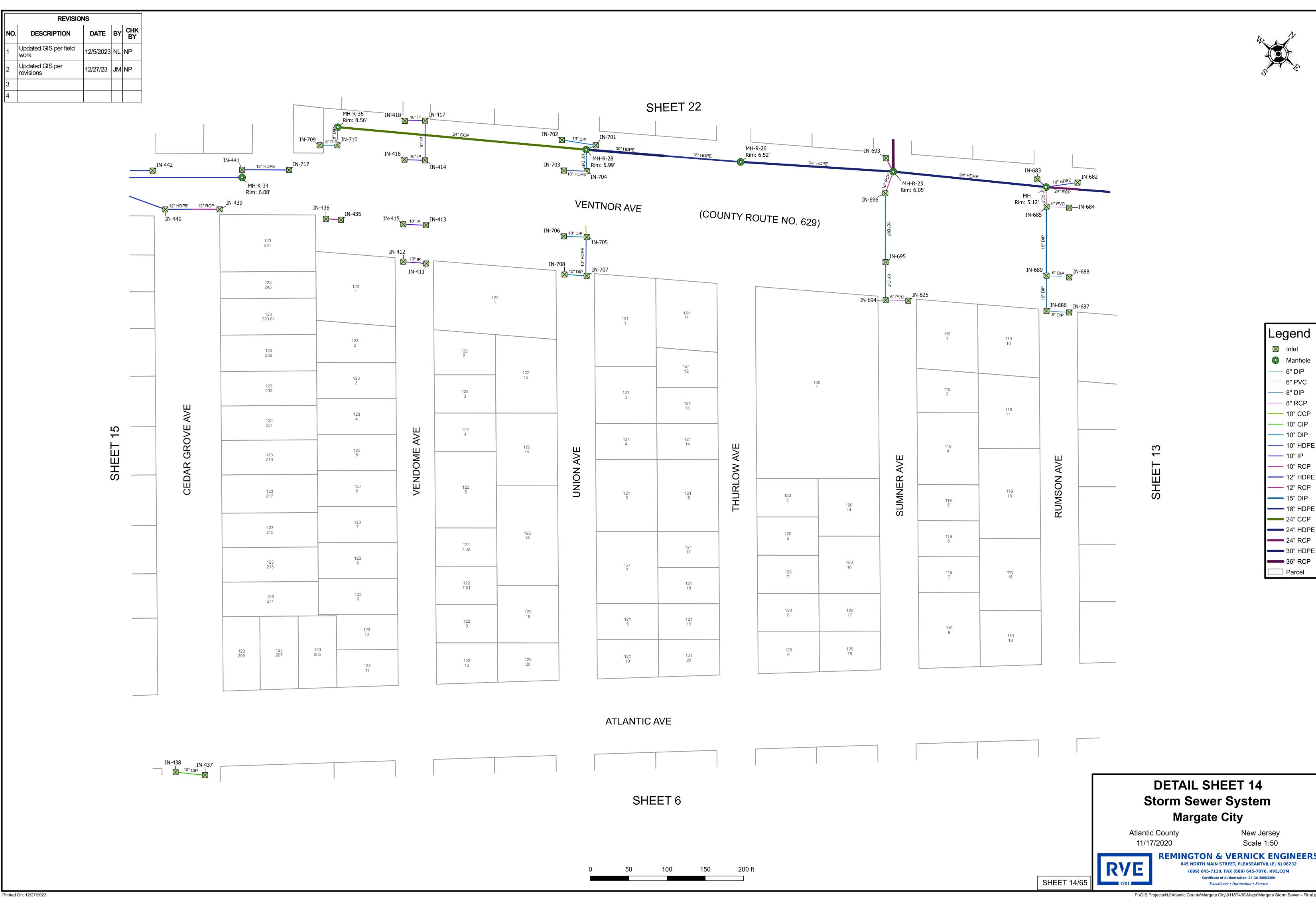


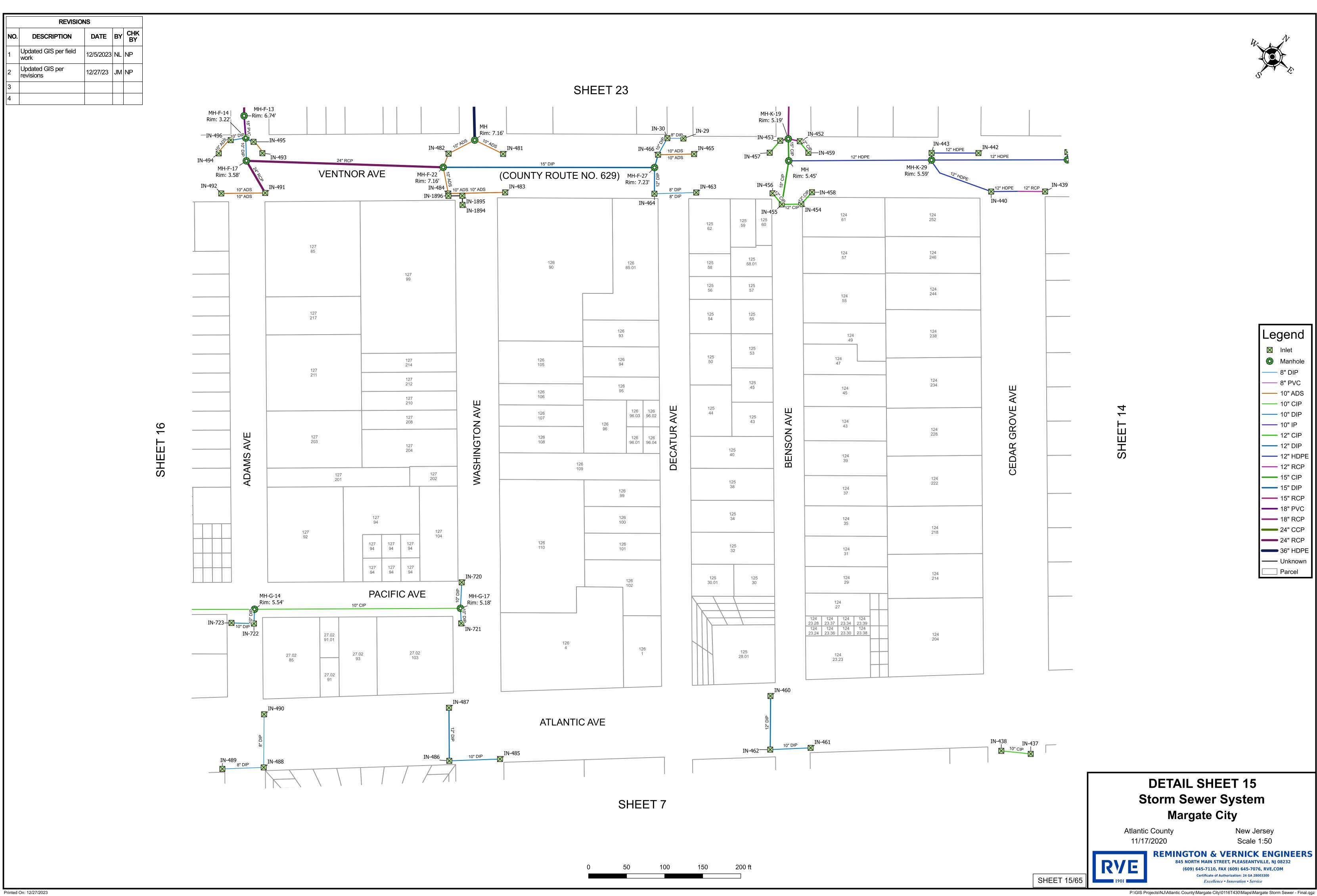
200 ft

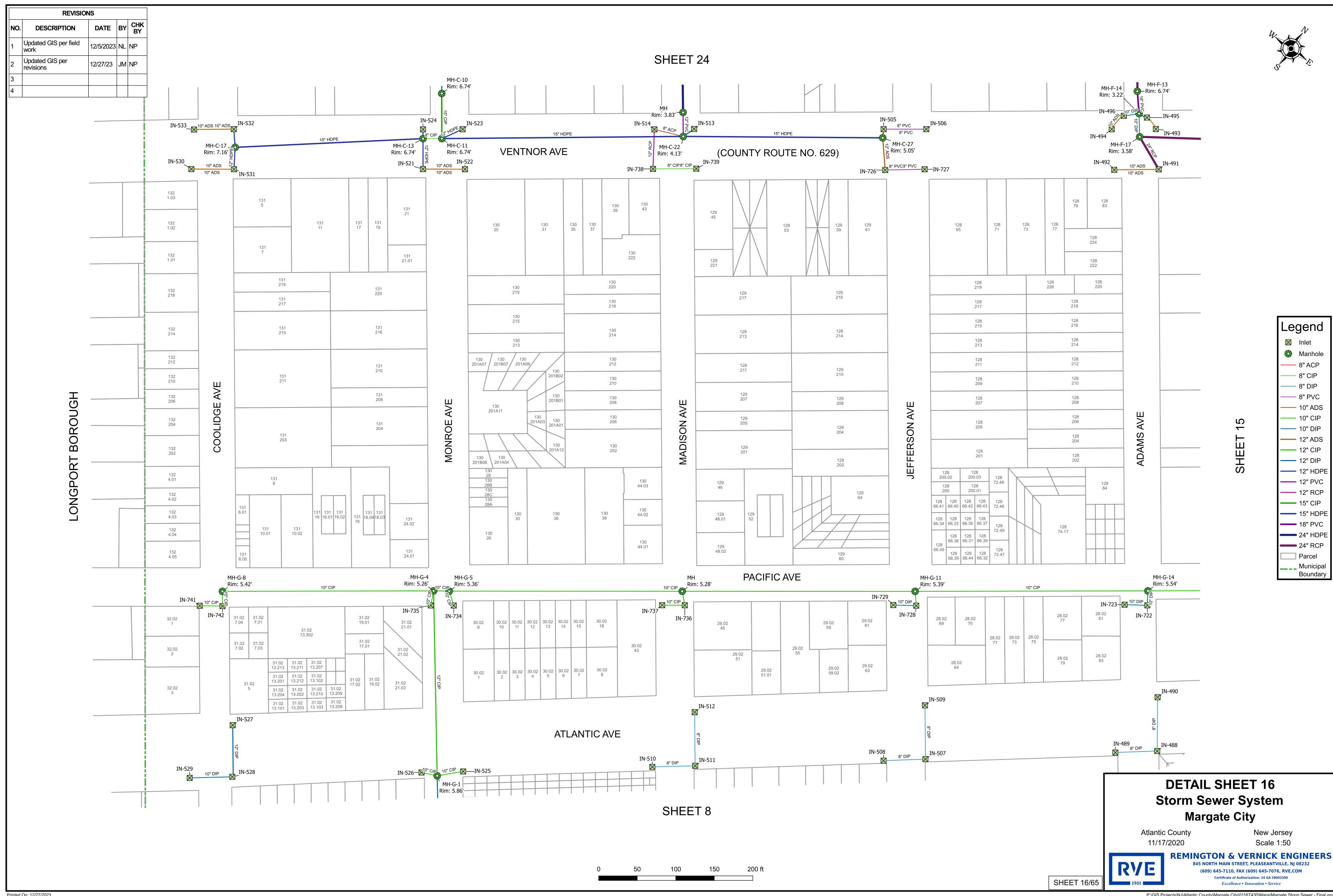
DETAIL SHEET 13
Storm Sewer System
Margate City

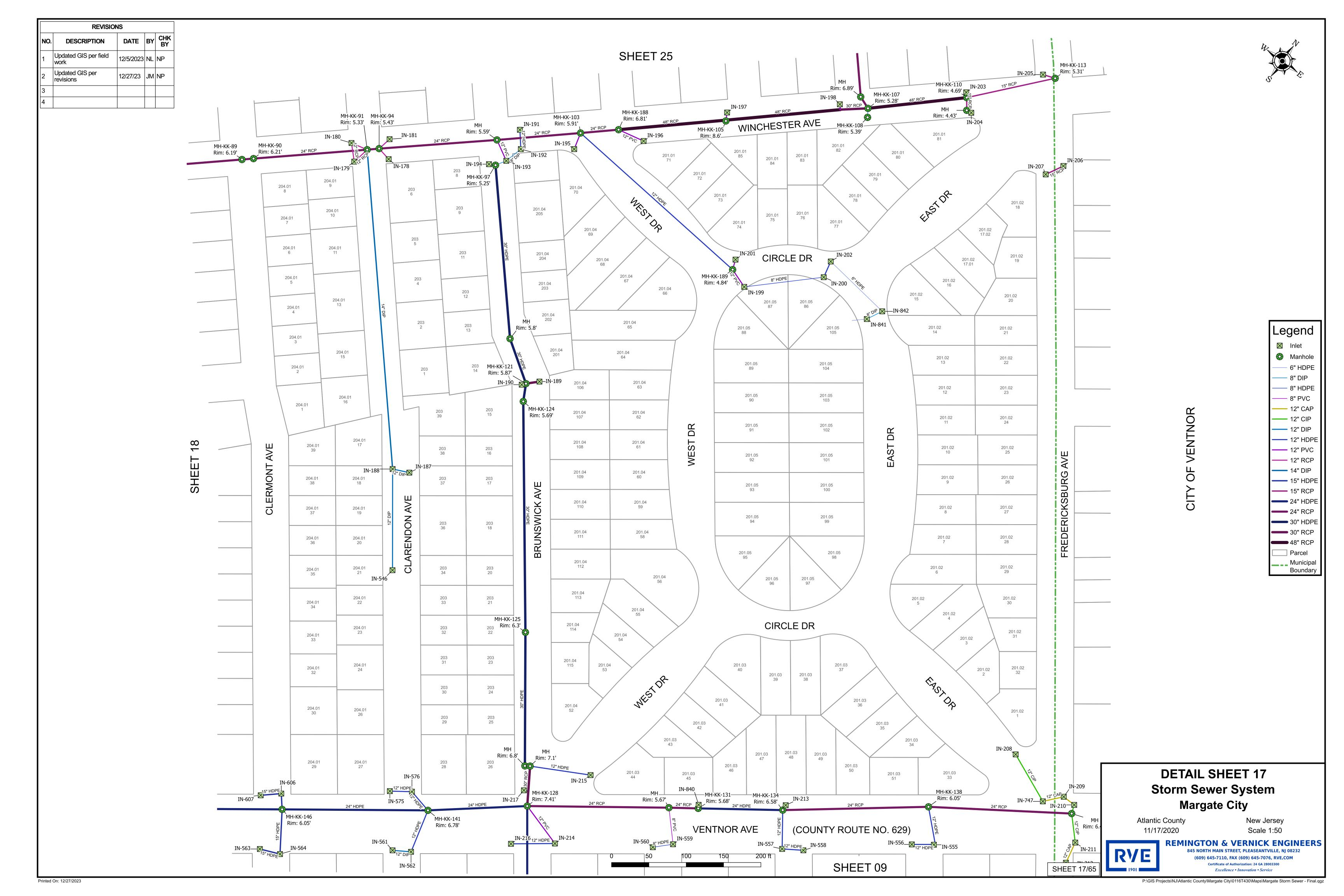
Atlantic County 11/17/2020 New Jersey Scale 1:50

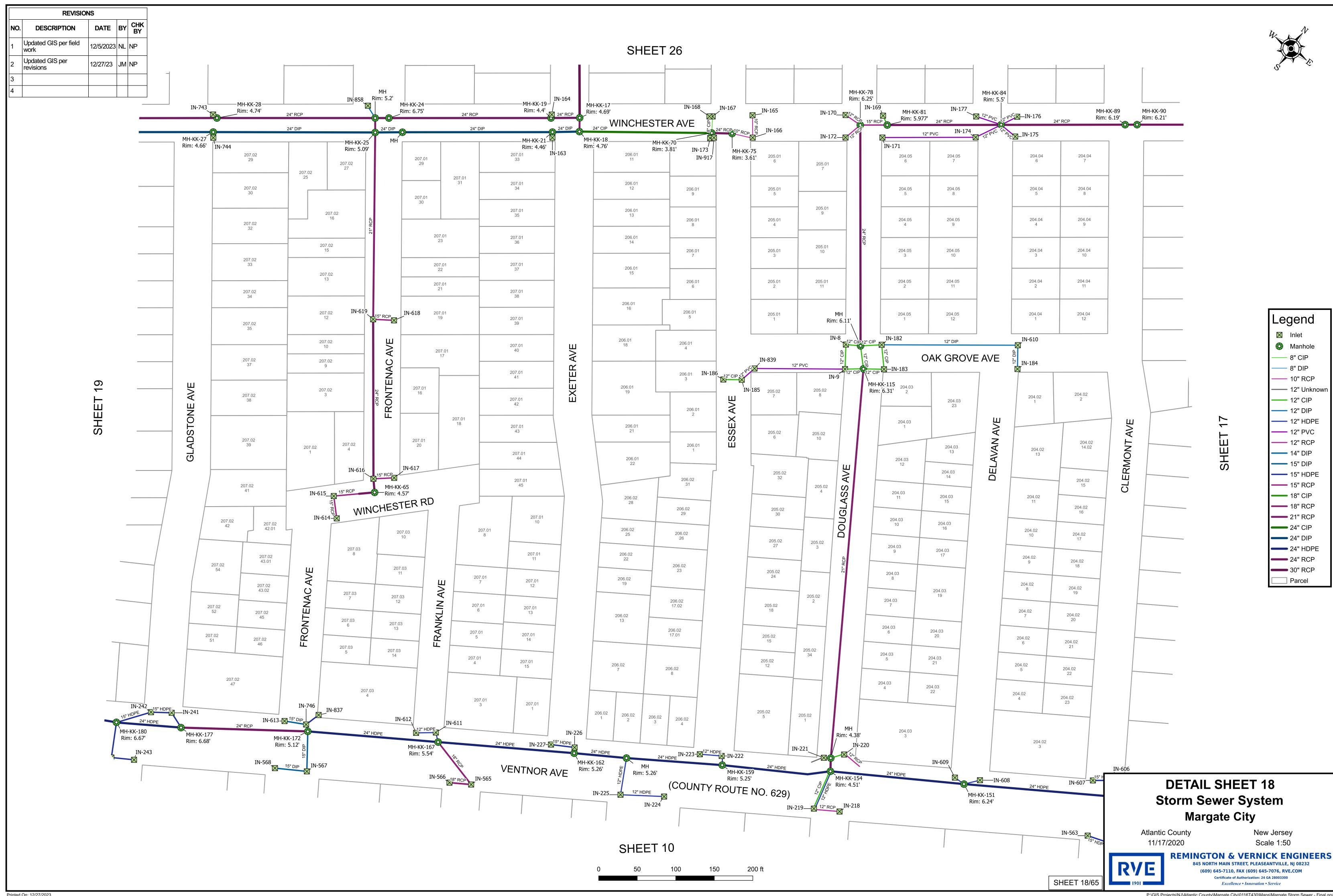


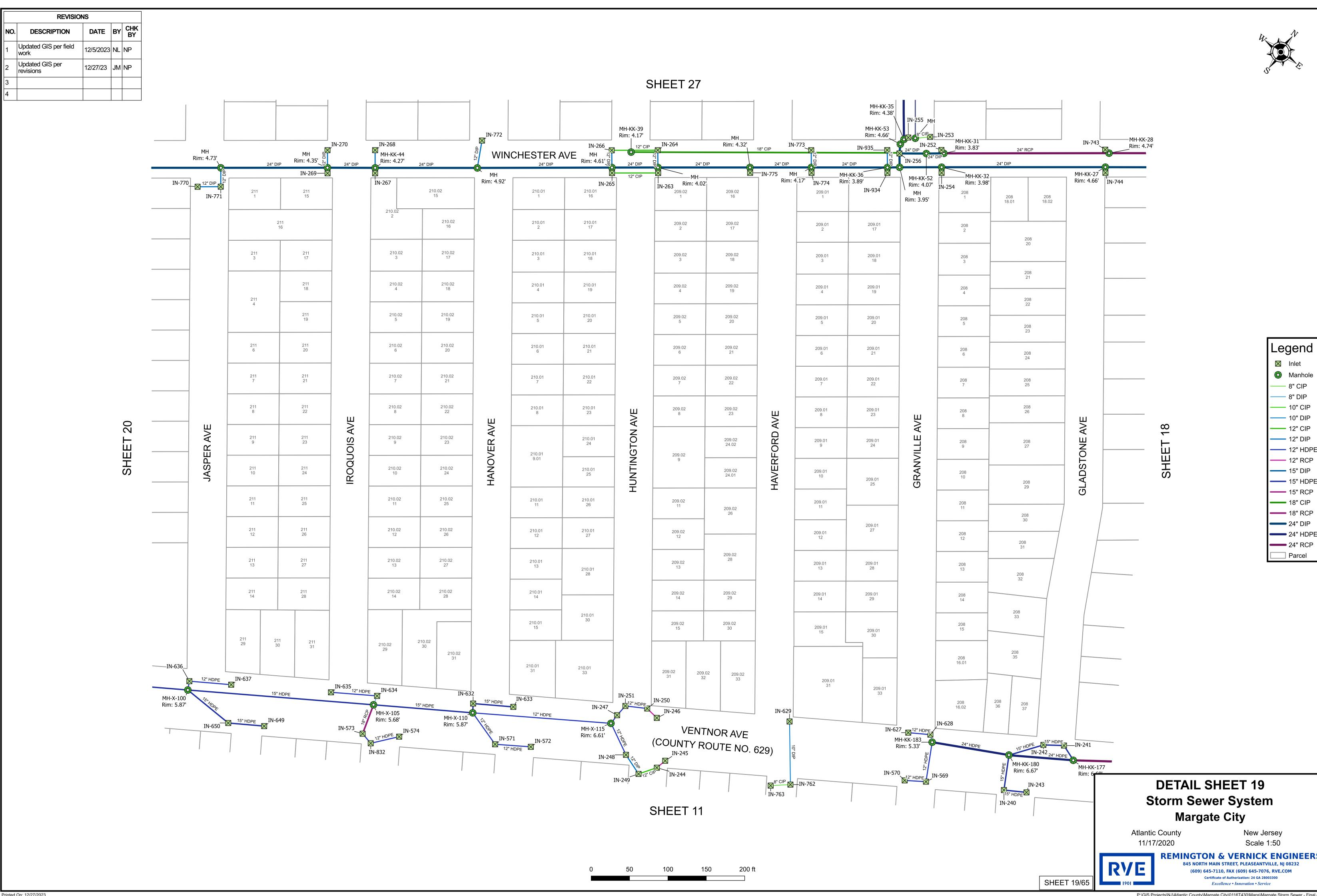














Manhole

---- 6" CIP

- 8" CIP

— 8" DIP

— 10" CIP

— 12" ACP

____ 15" ADS

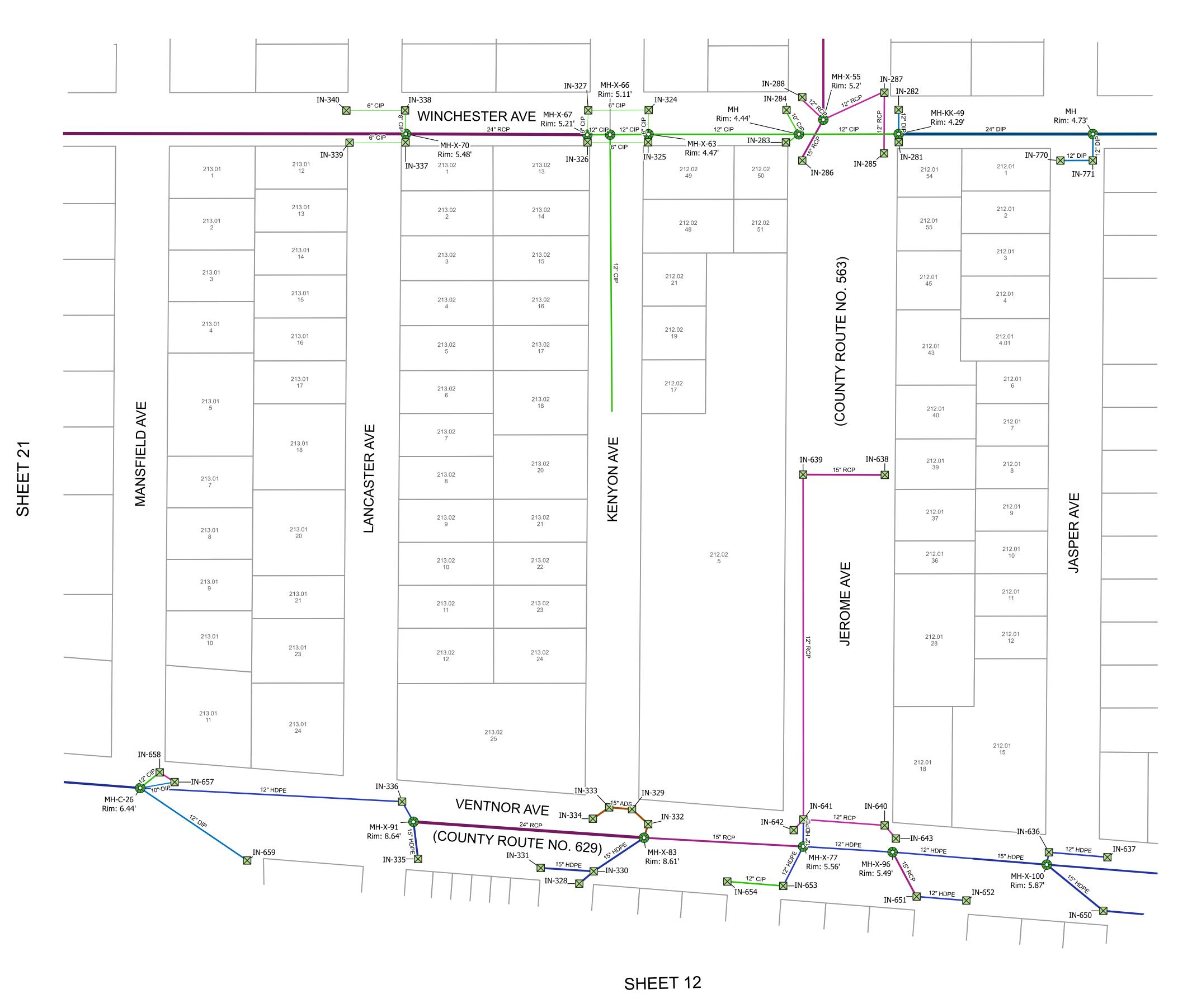
---- 15" HDPE

---- 15" RCP

24" RCP

— Unknown Parcel

SHEET 28



200 ft

DETAIL SHEET 20 Storm Sewer System Margate City

Atlantic County 11/17/2020

New Jersey Scale 1:50



SHEET 20/65

REVISIONS NO. DESCRIPTION DATE BY CHK BY 1 Updated GIS per field work 2 Updated GIS per revisions 12/27/23 JM NP 3 4										SHEET	29										
SHEET 22	IN-6 MH Rim: 5.: IN-	683 24" RC 12' PVC 685 6" PVC	218 218 218 218 3 218 3 218 4 218 6 218 7 218 8 218 9	218 10 218 11 218 12 218 13 218 14 218 15	GUINCY AVE	217 217 217 2 217 3 217 4 217 6 217 8	II	10" H H-R-43 n: 5.65' 6" TC N-673	IN-368 216 1 216 2 216 3 216 6 216 6 216 7 216 8 216 9 IN-671 IN-672 VENTNOR A	ESTER AVE 216 11 216 13 216 15 216 17 216 19 216 19 4VE (CC	•	215 1 215 3 215 6 215 7 215 8 215 9 215			214 214 2 214 3 214 3 214 4 7 214 5 214 9 214 9	214 11 214 12 214 13 214 15 214 18.01	MANSFIELD AVE WH-C-56 Kim: 6.44	IN-657	SHEET 20		Legend
		IN-686 8" DIP						10" DIP	4 IN-675 0 5	0 100	150	200 ft	IN-664 IN-667	8" DIP			6" TCP		Atlantic Cou	O EMINGTON & V 845 NORTH MAIN STREE (609) 645-7110, FAX Certificate of Author	System

REVISIONS NO. DESCRIPTION DATE I Updated GIS per field work Updated GIS per revisions 12/27/23 14	NL NP																						♦
												SHEET 30											
					1 [1															
	IN-434	10" DIP	IN-431	IN-430	12" DIP	IN-427	IN-426	10" DIP	IN-425				IN-406	IN-40:	$\overline{}$		_	MLI	MIL	IN-391 IN-	-390		
	IN-433	읖		10" DIP	10" DIP	N .	<u>\</u>			V	/INCHESTE	ER AVE	12	8" DIP	MH Rim: 5.08'	12" CIP	36" RCF	MH Rim: 7.82' 12" CIP		10" CIP 5 IN-	-389		
			224.02 3	224.02 224.02 2 1		223 1	223 9		222 1	222 9		221 1	IN-40 221 9	55	İN-404		MH-R-22 Rim: 7.53'	219 1	219	IN Soc			
						223	223 10		222 2	222 10		221 2	221		220 1	220 9		219 2	10			Lege Inle	
			224.02 4	224.02 5 6		2	223 11		222			221	221		220	2220		219 3	219 12			♀ Ma ——— 6"	nhole DIP
						223 3		— — —	222	222 12		3	11		220	220 11		219	219				CIP
			224.02 9	224.02 8 7			223 12	OME A	4		ION AVE	221 4	221 12	W AVE	220 4	220 12	3 AVE	240		AVE		—— 8" —— 10	RCP " CCP " CIP
		AVE			AVE	223	223 13	VEND	222 5	222 13	ONU	221 5	221	HURLO	220 5	220 13	UMNER	219 5	219 14	NOSMU			" DIP " HDPE
23		RDING	224.02 11	224.02 12	NOS		223	-	222			221 6	13	–	220		S RCP	219 6	219 15	 BU ■	HEET.	10 12 12	" RCP " CIP
H H		HAI	224.02 13.01	224.02 14	MIL	223 6	14		6	222 15		221 7	221 15		0	220 15		219 7	219 16				" HDPE " PVC
<u>\overline{\over</u>			224.02 13.02				223 15											219 8	219 17			— 15 — 15	" CIP " DIP
			224.02 15	224.02 16		223 8.01			222 8	222 16		221 8	221 16		220 8	220						15 ————————————————————————————————————	" HDPE " RCP
			224.02 17	224.02 18		223 8.02 IN-709 8" DIP	1H-R-36 .im: 8.56'	418 IP	ÎN-417 24" CCP	II	N-702	IN-701				220 16		219 9	219 18			24 ————————————————————————————————————	" HDPE " RCP
	IN-443	B 2" HDPE	IN-442 12" HDPE	IN-441	12" HDPE		I-710 IN-∠	416 10" IP	ÎN-414			30" HDPE	18" HDPE	MH Rir	1-R-26 m: 6.52'	24" HDPE	_IN-693	24" нг	IN-	-683 IN-	602	30 36 Pa	" RCP
	MH-K-29 Rim: 5.59'	^{12"} HDPE		12" RCP IN-439	MH-K-34 Rim: 6.08'	IN-43 <u>6</u>						ITNOR AVE					IN-696	MH-R-23 Rim: 6.05'	MH Rim: 5.	10" HDPE 24" RCP 24" RCP 6" PVC IN-6			
			IN-440			IN-430	IN-435 IN-4	115 10" IP	IN-413 (I	N-706 10" DIP		(Co	DUNTY R	OUTE NO. 6	29)	10" DIP		IN	I-685 □	0 1		
							IN	N-412			IN-708 5						IN-€	95	TN	7-689 IN COO			
								IN-411			10" DIP						10° DF 6" P'	/C IN-825		0-689 6" DIP IN-688 □ 0-10-10-10-10-10-10-10-10-10-10-10-10-10			
												SHEET 14			I		-			IN-686 IN-687			
																					Storm Se	SHEET 22 ewer System	
																					lantic County	New Jersey	
										0	50	100	150 200 ft						SHEET 22/	RVI	11/17/2020 REMINGT 845 NOR (609)	Scale 1:50 TON & VERNICK ENGIN RTH MAIN STREET, PLEASEANTVILLE, NJ 0823 0) 645-7110, FAX (609) 645-7076, RVE.COM Certificate of Authorization: 24 GA 28003300 Excellence • Innovation • Service	EERS

P:\GIS Projects\NJ\Atlantic County\Margate City\0116T430\Maps\Margate Storm Sewer - Final.qgz

Printed On: 12/27/2023

REVISIONS									
NO.	DESCRIPTION	DATE	BY	CHK BY					
1	Updated GIS per field work	12/5/2023	NL	NP					
2	Updated GIS per revisions	12/27/23	JM	NP					
3									
4									



Manhole

- 8" DIP

— 10" ADS

— 12" ADS

---- 12" HDPE

— 12" PVC

____ 15" HDPE

— 15" RCP

18" PVC

24" CCP

— Unknown

__ Parcel

24" RCP



SHEET 15

DETAIL SHEET 23 Storm Sewer System Margate City

Atlantic County 11/17/2020

New Jersey Scale 1:50



SHEET 23/65

REMINGTON & VERNICK ENGINEERS

845 NORTH MAIN STREET, PLEASEANTVILLE, NJ 08232

(609) 645-7110, FAX (609) 645-7076, RVE.COM

Certificate of Authorization: 24 GA 28003300

	REVISIONS									
NO.	DESCRIPTION	DATE	BY	CHK BY						
1	Updated GIS per field work	12/5/2023	NL	NP						
2	Updated GIS per revisions	12/27/23	JM	NP						
3										
4										



Manhole

----- 8" ACP

---- 8" DIP

----- 8" PVC

— 10" ADS

---- 10" DIP

---- 10" HDPE ---- 12" ADS

— 12" RCP

—— 15" CIP

---- 15" HDPE

—— 18" PVC

24" HDPE

___ Parcel

___ Municipal
Boundary

Inlet



DETAIL SHEET 24 Storm Sewer System Margate City

Atlantic County 11/17/2020 New Jersey Scale 1:50



SHEET 24/65

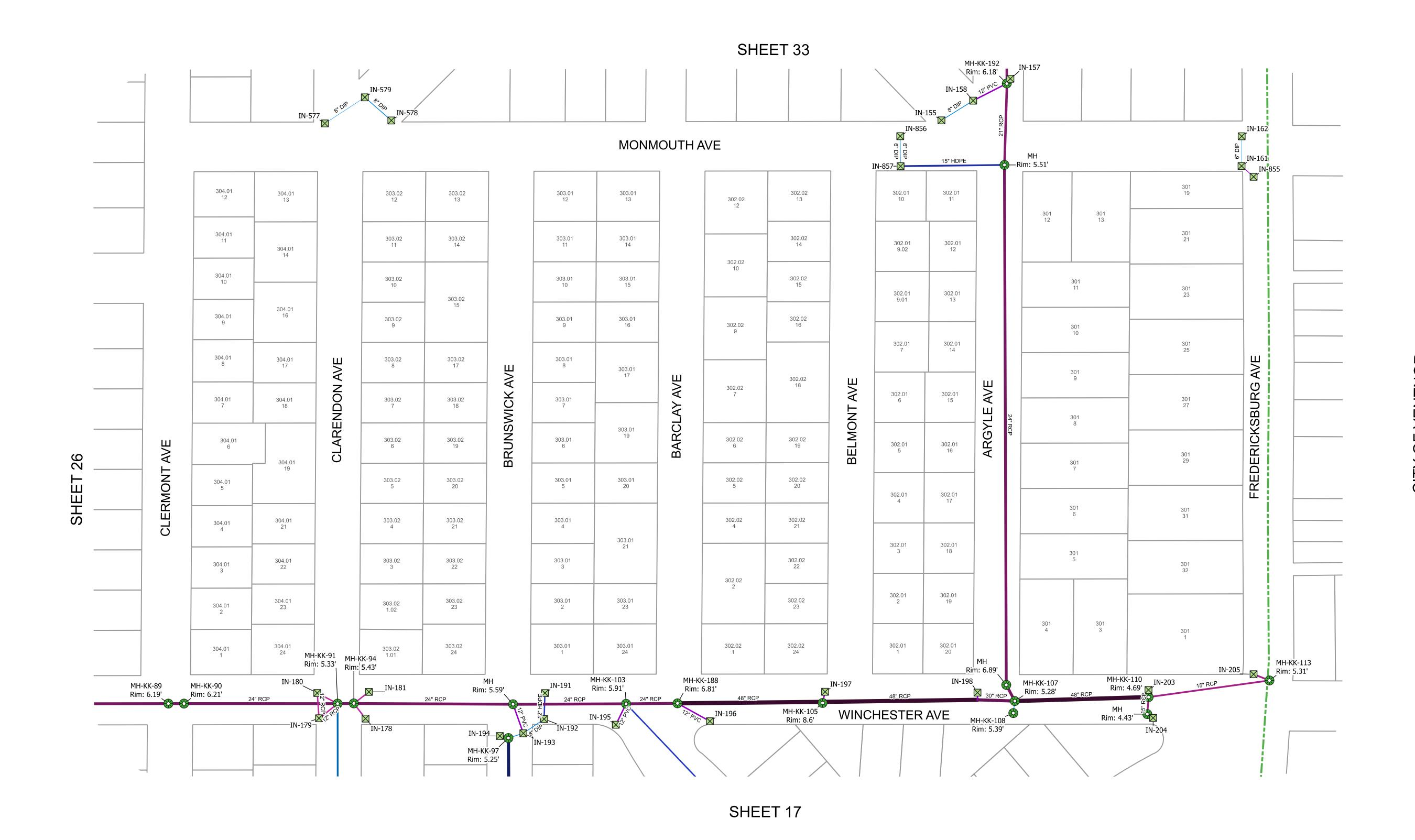
REMINGTON & VERNICK ENGINEERS

845 NORTH MAIN STREET, PLEASEANTVILLE, NJ 08232

(609) 645-7110, FAX (609) 645-7076, RVE.COM

Certificate of Authorization: 24 GA 28003300





200 ft

Manhole

G" DIP

G" HDPE

CIP

B" DIP

B" HDPE

PVC

12" DIP

12" HDPE

12" RCP

14" DIP

15" HDPE

15" RCP

24" RCP

30" HDPE

30" RCP

RCP

Parcel

Municipal

Legend

Boundary

DETAIL SHEET 25 Storm Sewer System Margate City

Atlantic County 11/17/2020 New Jersey Scale 1:50



REVISIONS									
NO.	DESCRIPTION	DATE	BY	CHK BY					
1	Updated GIS per field work	12/5/2023	NL	NP					
2	Updated GIS per revisions	12/27/23	JM	NP					
3									
1									



Manhole

— 8" CIP

— 10" CIP

— 10" DIP

— 12" CIP

---- 12" DIP

---- 15" RCP

Parcel

■ Inlet



SHEET 18

DETAIL SHEET 26 Storm Sewer System Margate City

Atlantic County 11/17/2020 New Jersey Scale 1:50



SHEET 26/65

REMINGTON & VERNICK ENGINEERS

845 NORTH MAIN STREET, PLEASEANTVILLE, NJ 08232

(609) 645-7110, FAX (609) 645-7076, RVE.COM

Certificate of Authorization: 24 GA 28003300

	REVISIONS										
NO.	DESCRIPTION	DATE	BY	CHK BY							
1	Updated GIS per field work	12/5/2023	NL	NP							
2	Updated GIS per revisions	12/27/23	JM	NP							
3											
4											



Manhole

— 6" HDPE

- 6" PVC

24" Unknowr

—— 24" HDPE

Parcel



DETAIL SHEET 27 Storm Sewer System Margate City

Atlantic County 11/17/2020 New Jersey Scale 1:50



SHEET 27/65

REVISIONS									
NO.	DESCRIPTION	DATE	BY	CHK BY					
1	Updated GIS per field work	12/5/2023	NL	NP					
2	Updated GIS per revisions	12/27/23	JM	NP					
3									
1									



Manhole

— 6" PVC

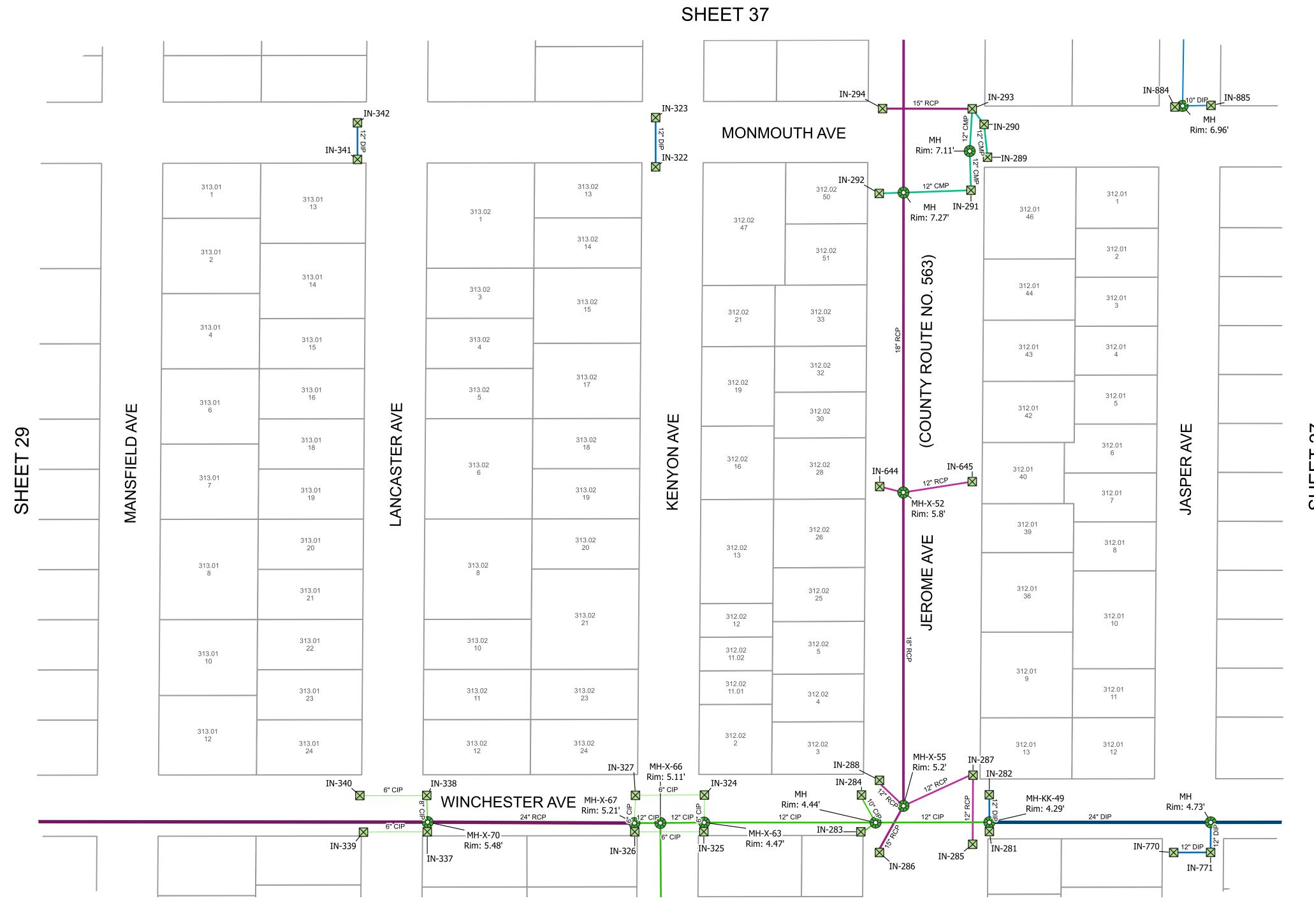
- 8" CIP

— 12" ACP

---- 15" HDPE

---- 15" RCP

Parcel



SHEET 20

200 ft

DETAIL SHEET 28 Storm Sewer System Margate City

Atlantic County 11/17/2020 New Jersey Scale 1:50



REVISIONS									
NO.	DESCRIPTION	DATE	BY	CHK BY					
1	Updated GIS per field work	12/5/2023	NL	NP					
2	Updated GIS per revisions	12/27/23	JM	NP					
3									



Manhole

--- 6" CIP

____ 12" ACP

12" CIP
12" DIP

—— 18" CIP

Parcel

Inlet

SHEET 38



SHEET 21

DETAIL SHEET 29 Storm Sewer System Margate City

Atlantic County 11/17/2020 New Jersey Scale 1:50



	REVISIONS										
NO.	DESCRIPTION	DATE	BY	CHK BY							
1	Updated GIS per field work	12/5/2023	NL	NP							
2	Updated GIS per revisions	12/27/23	JM	NP							
3											



Manhole

---- 8" DIP

—— 10" CIP

---- 12" HDPE

— 12" PVC

__ Parcel



SHEET 22

DETAIL SHEET 30 Storm Sewer System Margate City

Atlantic County 11/17/2020 New Jersey Scale 1:50



SHEET 30/65

REMINGTON & VERNICK ENGINEERS

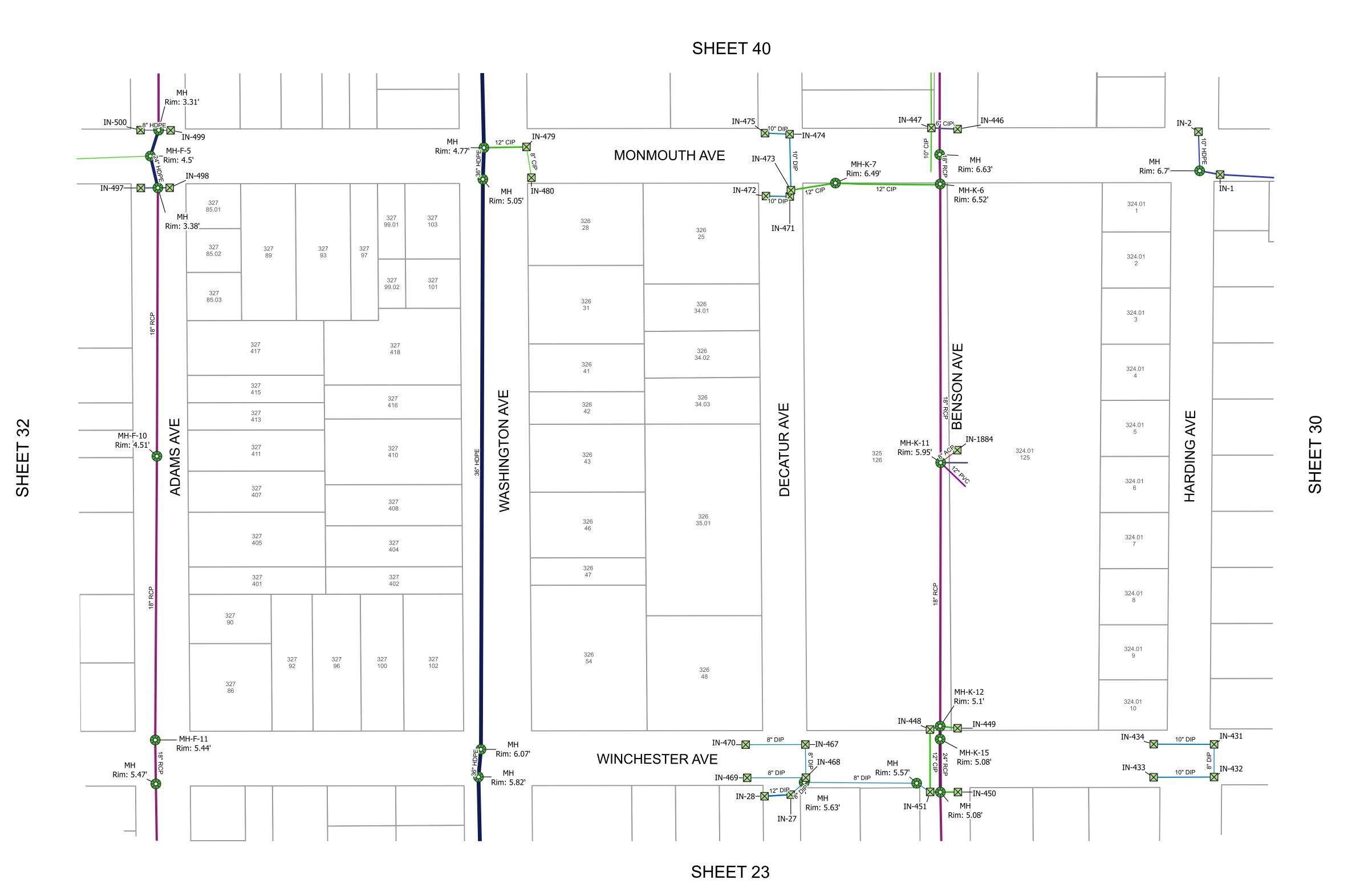
845 NORTH MAIN STREET, PLEASEANTVILLE, NJ 08232

(609) 645-7110, FAX (609) 645-7076, RVE.COM


Certificate of Authorization: 24 GA 28003300

REVISIONS									
NO.	DESCRIPTION	DATE	BY	CHK BY					
1	Updated GIS per field work	12/5/2023	NL	NP					
2	Updated GIS per revisions	12/27/23	JM	NP					
3									
1									





200 ft



Legend

Manhole

DETAIL SHEET 31 Storm Sewer System Margate City

Atlantic County 11/17/2020 New Jersey Scale 1:50



EMINGTON & VERNICK ENGINEERS
845 NORTH MAIN STREET, PLEASEANTVILLE, NJ 08232
(609) 645-7110, FAX (609) 645-7076, RVE.COM
Certificate of Authorization: 24 GA 28003300

REVISIONS						
NO.	DESCRIPTION	DATE	BY	CHK BY		
1	Updated GIS per field work	12/5/2023	NL	NP		
2	Updated GIS per revisions	12/27/23	JM	NP		
3						
1						



Manhole

---- 8" CIP

---- 8" DIP

---- 8" HDPE

----- 8" PVC

---- 10" CIP

---- 10" HDPE

---- 12" CIP

---- 12" DIP

---- 12" HDPE

12" TCP 15" HDPE

21" CIP

___ Parcel

___ Municipal

Boundary



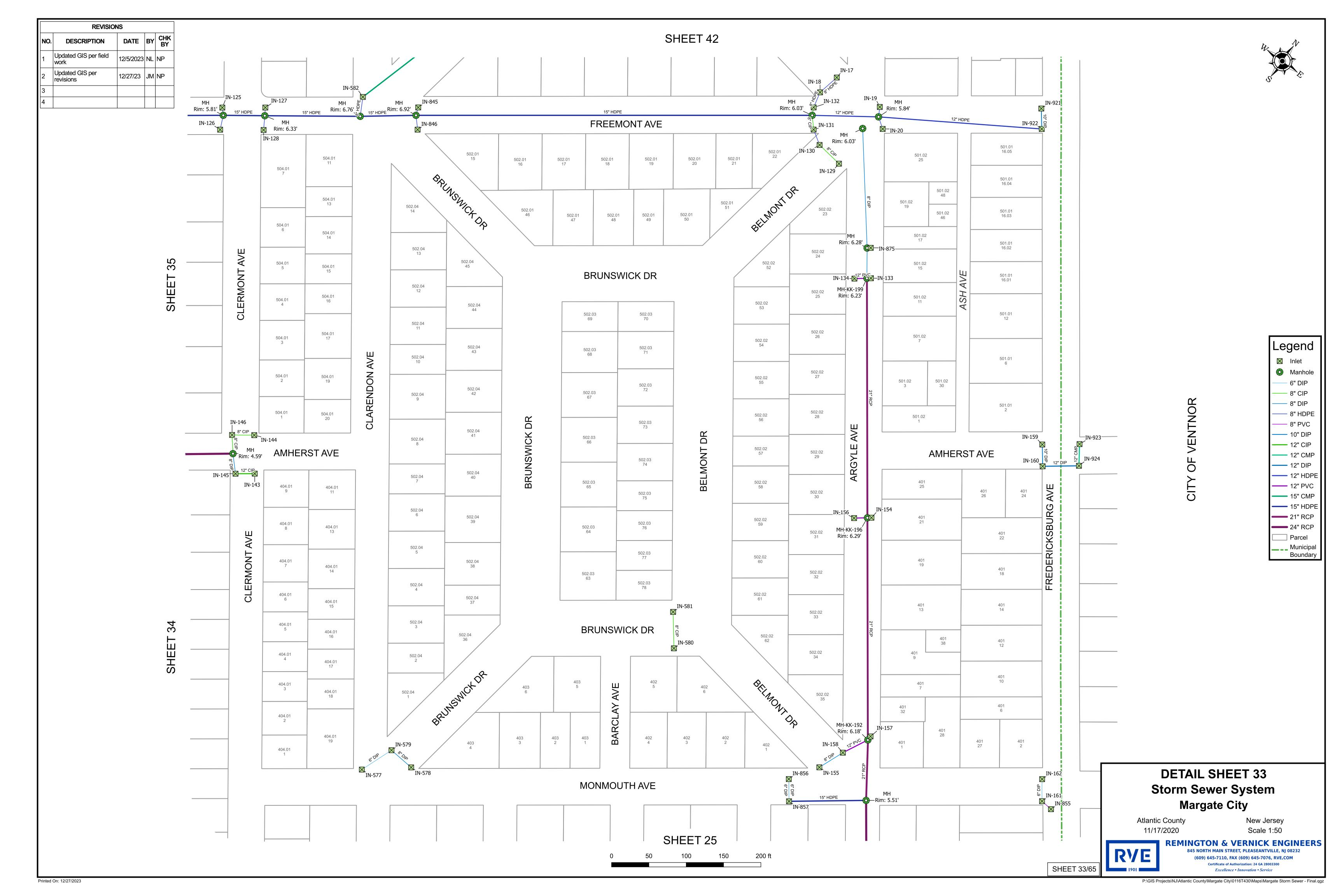
SHEET 24

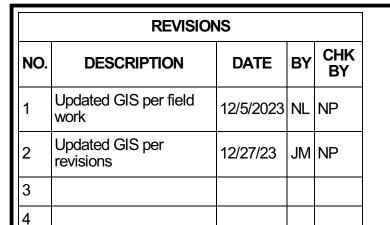
DETAIL SHEET 32 Storm Sewer System Margate City

Atlantic County 11/17/2020 New Jersey Scale 1:50

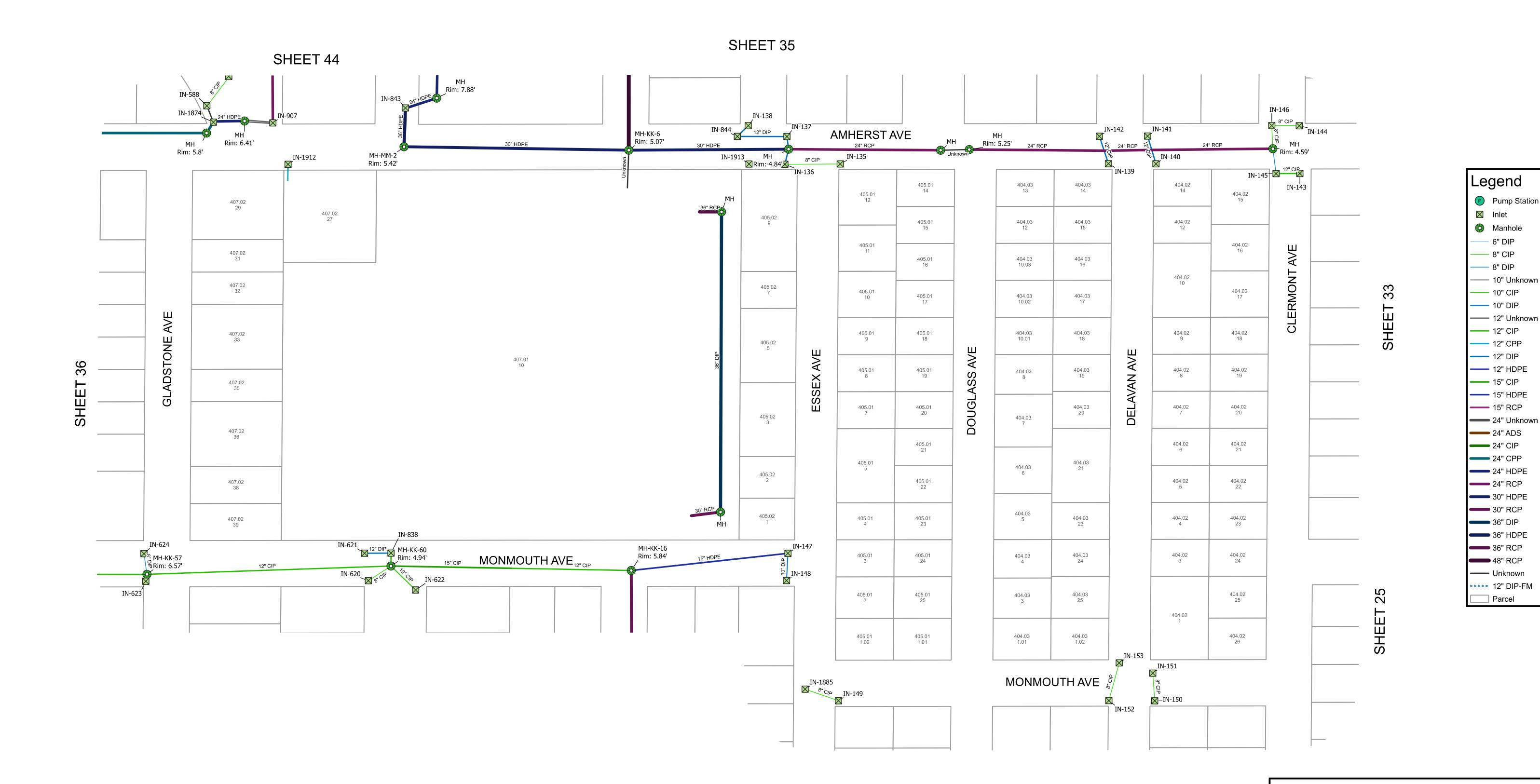


SHEET 32/65









SHEET 26

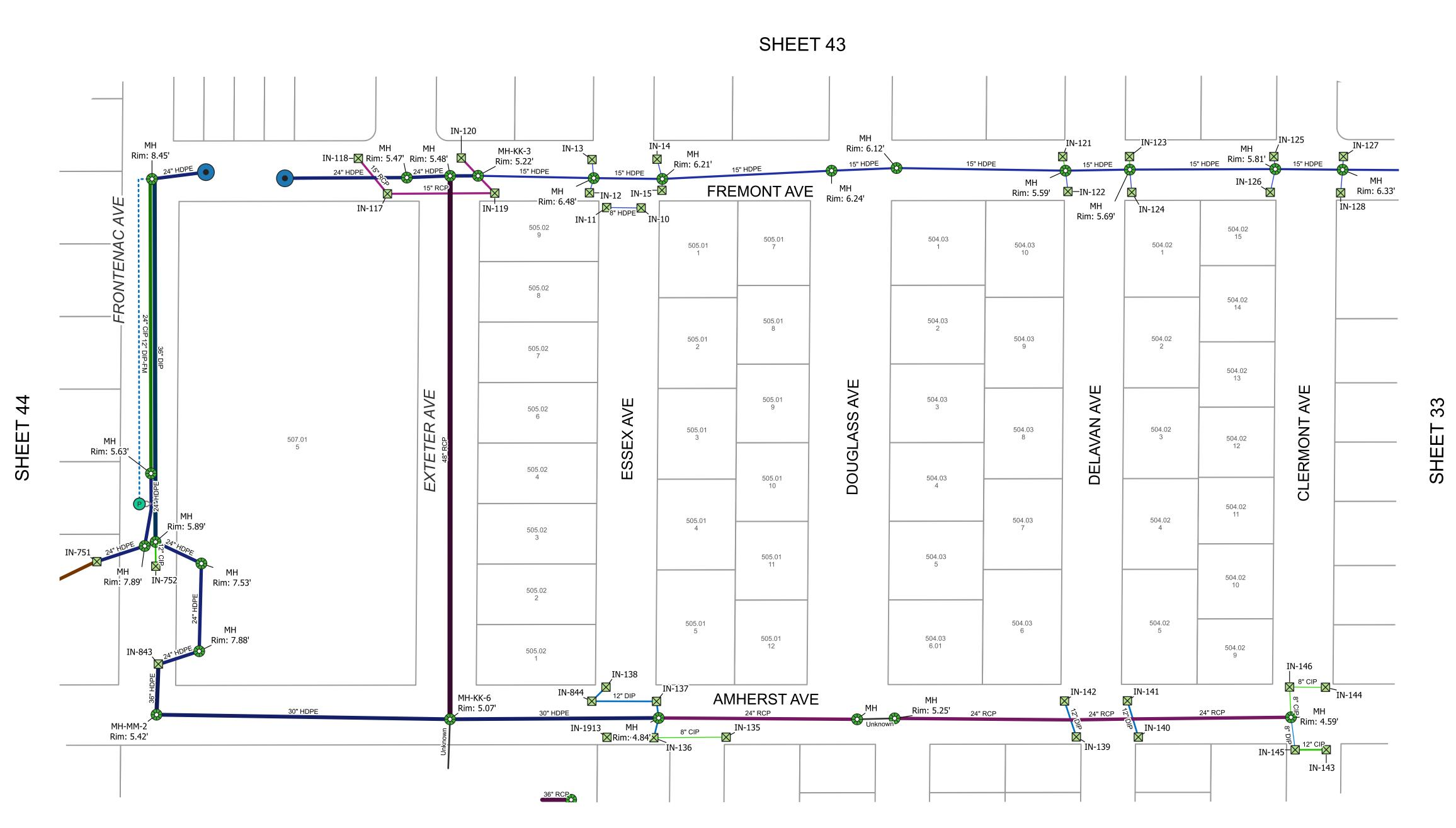
200 ft

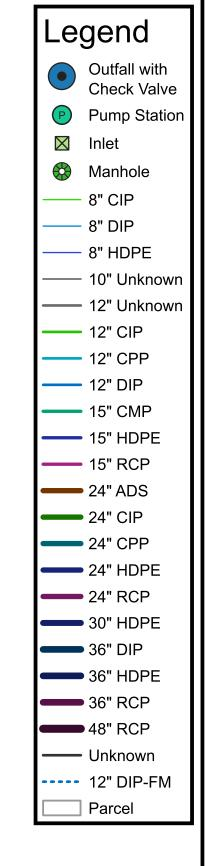
Atlantic County 11/17/2020 New Jersey Scale 1:50



REVISIONS						
NO.	DESCRIPTION	DATE	BY	CHK BY		
1	Updated GIS per field work	12/5/2023	NL	NP		
2	Updated GIS per revisions	12/27/23	JM	NP		
3						
1						







SHEET 34

200 ft

DETAIL SHEET 35 Storm Sewer System Margate City

Atlantic County 11/17/2020

New Jersey Scale 1:50



REVISIONS				
NO.	DESCRIPTION	DATE	BY	CHK BY
1	Updated GIS per field work	12/5/2023	NL	NP
2	Updated GIS per revisions	12/27/23	JM	NP
3				
4				





Legend Pump Station Inlet Manhole ---- 6" CIP ---- 6" HDPE - 6" PVC — 8" CIP — 10" Unknown —— 10" CIP — 12" Unknown — 12" CIP — 12" CMP ---- 12" HDPE ---- 12" RCP ---- 15" HDPE ____ 15" RCP 24" Unknown 24" ADS 24" CIP 24" CPP 24" HDPE **24"** RCP — Unknown ---- 12" DIP-FM Parcel

DETAIL SHEET 36 Storm Sewer System Margate City

Atlantic County 11/17/2020 New Jersey Scale 1:50



SHEET 36/65

REVISIONS					
NO.	DESCRIPTION	DATE	BY	CHK BY	
1	Updated GIS per field work	12/5/2023	NL	NP	
2	Updated GIS per revisions	12/27/23	JM	NP	
3					



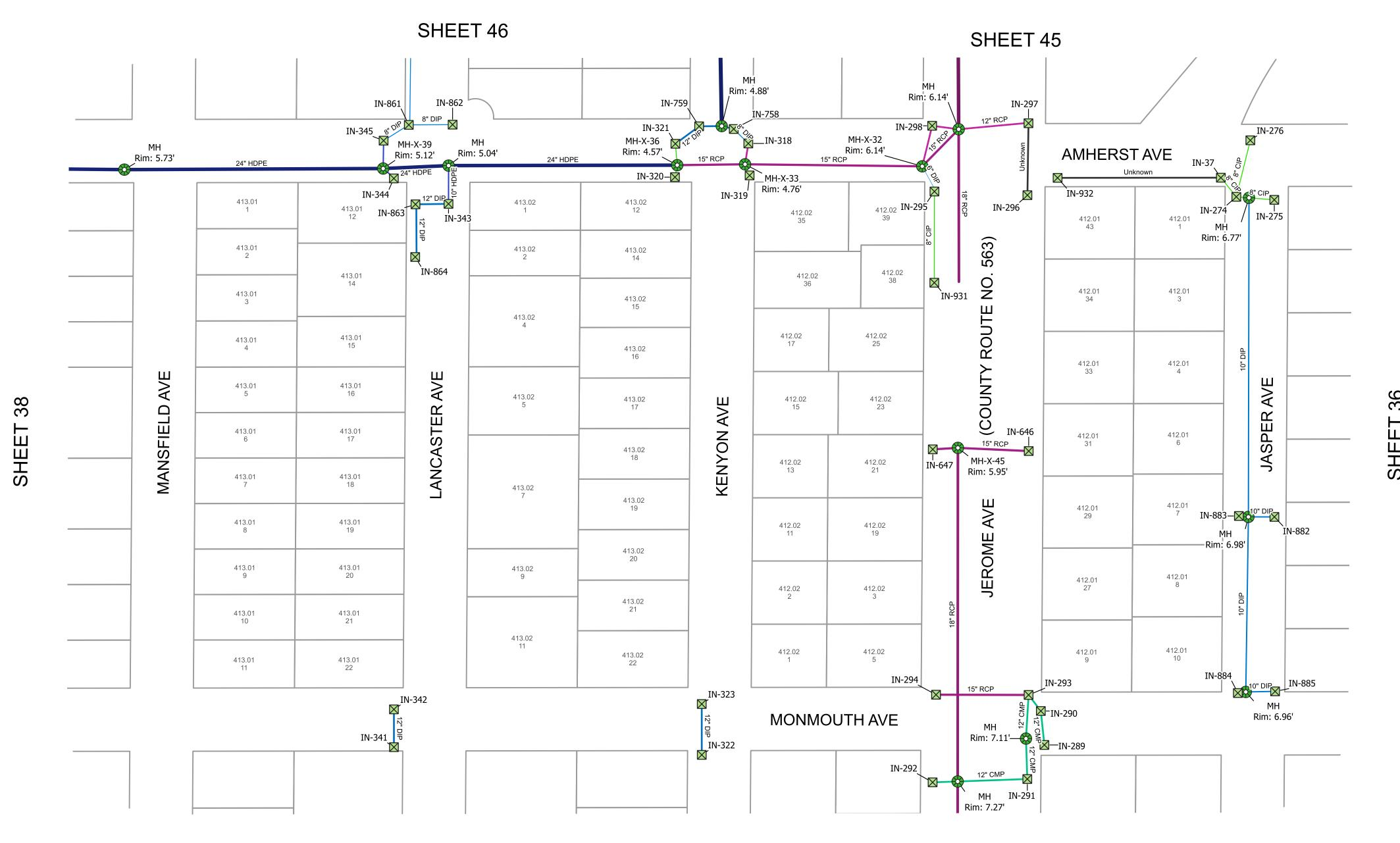
Manhole

— 6" PVC

— 12" CMP

— Unknown

Parcel



SHEET 28

200 ft

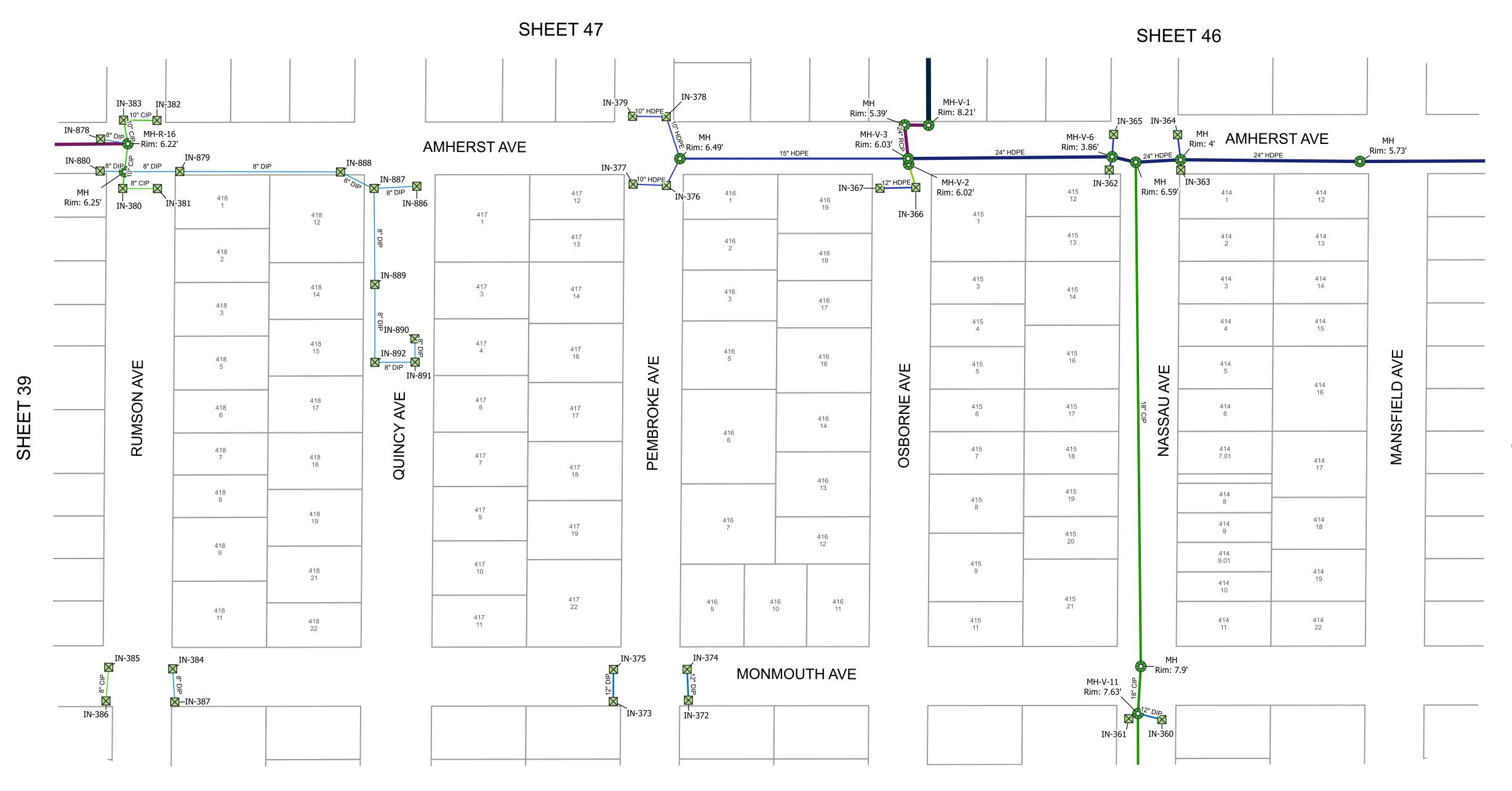
DETAIL SHEET 37 Storm Sewer System Margate City

Atlantic County 11/17/2020 New Jersey Scale 1:50



REVISIONS				
NO.	DESCRIPTION	DATE	BY	CHK BY
1	Updated GIS per field work	12/5/2023	NL	NP
2	Updated GIS per revisions	12/27/23	JM	NP
3				
1				





Legend Outfall with Check Valve Outfall without Check Valve Manhole ---- 8" CIP ---- 8" PVC — 10" CIP ---- 10" HDPE —— 12" HDPE —— 15" HDPE **——** 24" HDPE Parcel

SHEET 29

DETAIL SHEET 38 Storm Sewer System Margate City

Atlantic County 11/17/2020

New Jersey Scale 1:50



SHEET 38/65

REVISIONS				
NO.	DESCRIPTION	DATE	BY	CHK BY
1	Updated GIS per field work	12/5/2023	NL	NP
2	Updated GIS per revisions	12/27/23	JM	NP
3				
4				



Inlet

Manhole Manhole

—— 10" CIP

---- 10" HDPE

---- 10" PVC

---- 12" PVC

— 12" RCP

—— 18" RCP

24" RCP

42" RCP

Parcel

Outfall without Check Valve



DETAIL SHEET 39 Storm Sewer System Margate City

Atlantic County 11/17/2020 New Jersey Scale 1:50



REMINGTON & VERNICK ENGINEERS

845 NORTH MAIN STREET, PLEASEANTVILLE, NJ 08232

(609) 645-7110, FAX (609) 645-7076, RVE.COM

Certificate of Authorization: 24 GA 28003300

REVISIONS					
NO.	DESCRIPTION	DATE	BY	CHK BY	
1	Updated GIS per field work	12/5/2023	NL	NP	
2	Updated GIS per revisions	12/27/23	JM	NP	
3					
1					



Outfall with Check Valve

Manhole

— 8" ACP

— 8" CIP

- 8" HDPE

- 8" PVC

---- 12" PVC

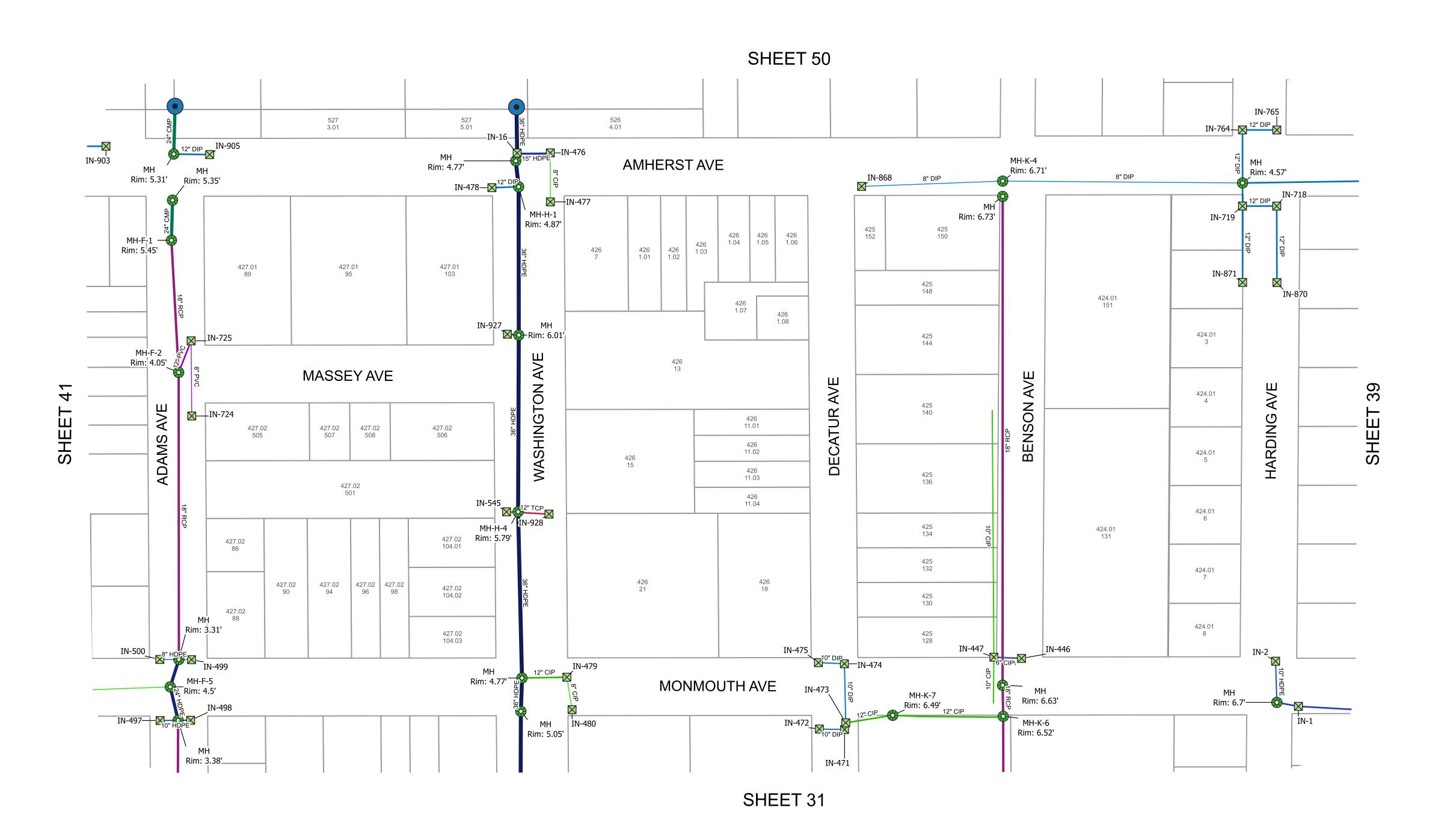
---- 15" HDPE

— Unknown

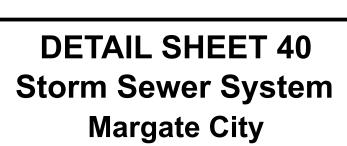
Parcel

___ Municipal

Boundary



200 ft



Atlantic County 11/17/2020 New Jersey Scale 1:50



	REVISIONS				
NO.	DESCRIPTION	DATE	BY	CHK BY	
1	Updated GIS per field work	12/5/2023	NL	NP	
2	Updated GIS per revisions	12/27/23	JM	NP	
3					
1					



SHEET 51 MH Rim: 6.5' _{15" RCP} MH Rim: 5.75' AMHERST AVE MH Rim: 5.25' MH Rim: 5.31' MH _Rim: 5.35' IN-895 MH-C-1_Rim: 5.4' IN-26 6" DIP IN-25 Rim: 5.65' 428 428 428 428 428 428 428 428 428 81.04 81.05 81.06 81.07 81.08 429 57 431 5.02 431 5.03 430 25.03 430 25.04 432 3.07 430 35 430 39 0 | | MH _ | Rim: 4.98 428 81.02 432 3.06 429 63 431 5.05 428 81.13 432 3.05 LONGPORT BOROUGH 428 81.14 431 5.06 428 511 MH-F-2 Rim: 4.05' FFERSON AVE 428 509 428 510 COOLIDGE AVE 428 507 428 508 428 505 431 5.07 ADA 430 504 432 3.01 432 2.01 431 22.04 428 66.03 430 44 430 28.04 432 2.02 431 22.03 429 50 429 56 428 74 428 78 430 32 429 54 429 60 431 16 430 28.03 430 38 428 66.02 432 1.01 431 22.02 428 82.02 Rim: 3.31' Rim: 3.62' 22.01 428 66.01 Rim: 4.53' 432 1.02

IN-518

MH Rim: 4.76'___

MONMOUTH AVE

24" HDPE


MH ´ Rim: 4.07' 첫

> MH Rim: 3.62'

MH __ Rim: 4.97'

⊠—IN-538

Rim: 4.95'



Legend

Outfall with Check Valve

SHEET 32

MH-E-3 Rim: 4.93'

IN-502 N-502

DETAIL SHEET 41 Storm Sewer System Margate City

Atlantic County 11/17/2020 New Jersey Scale 1:50



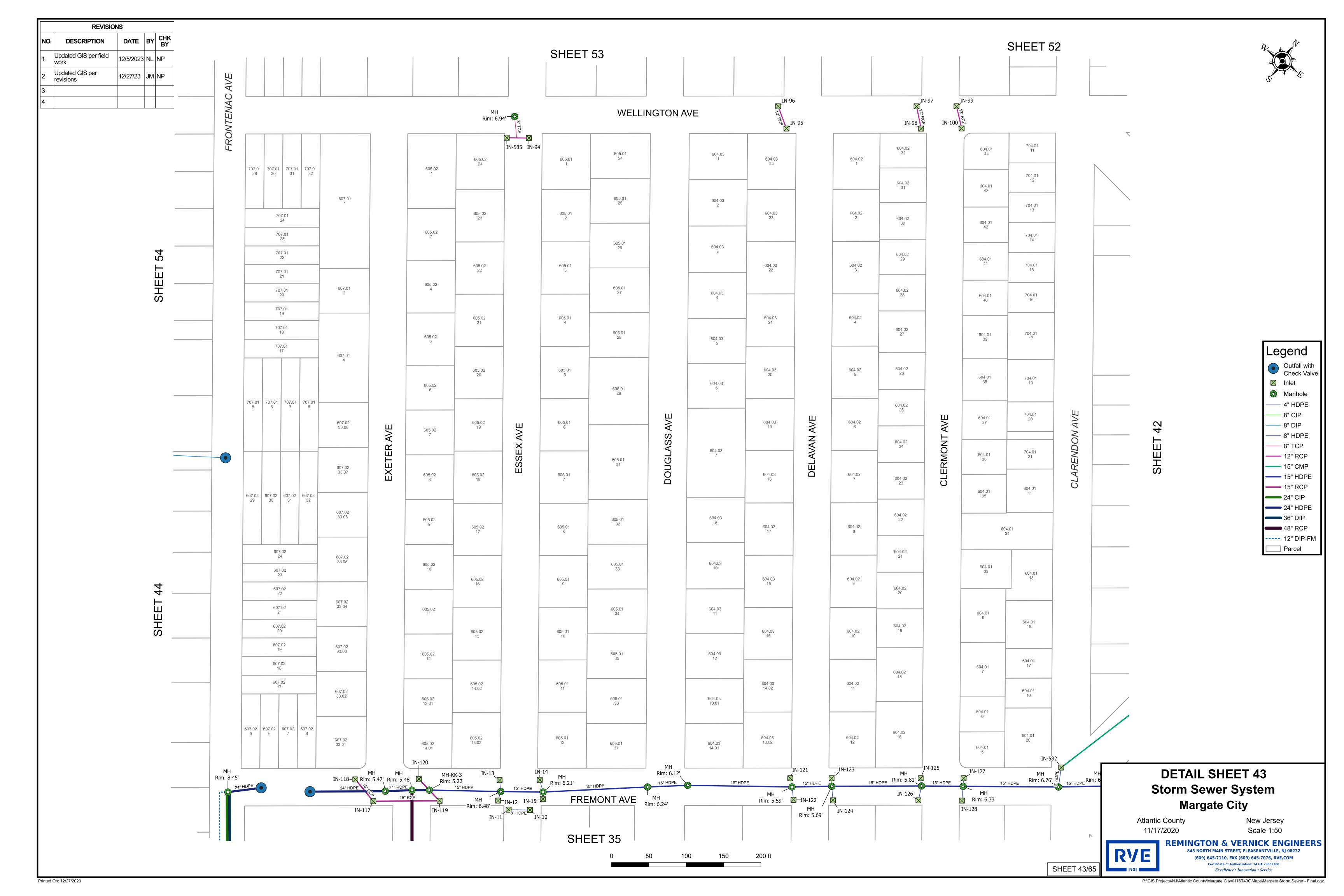
SHEET 41/65

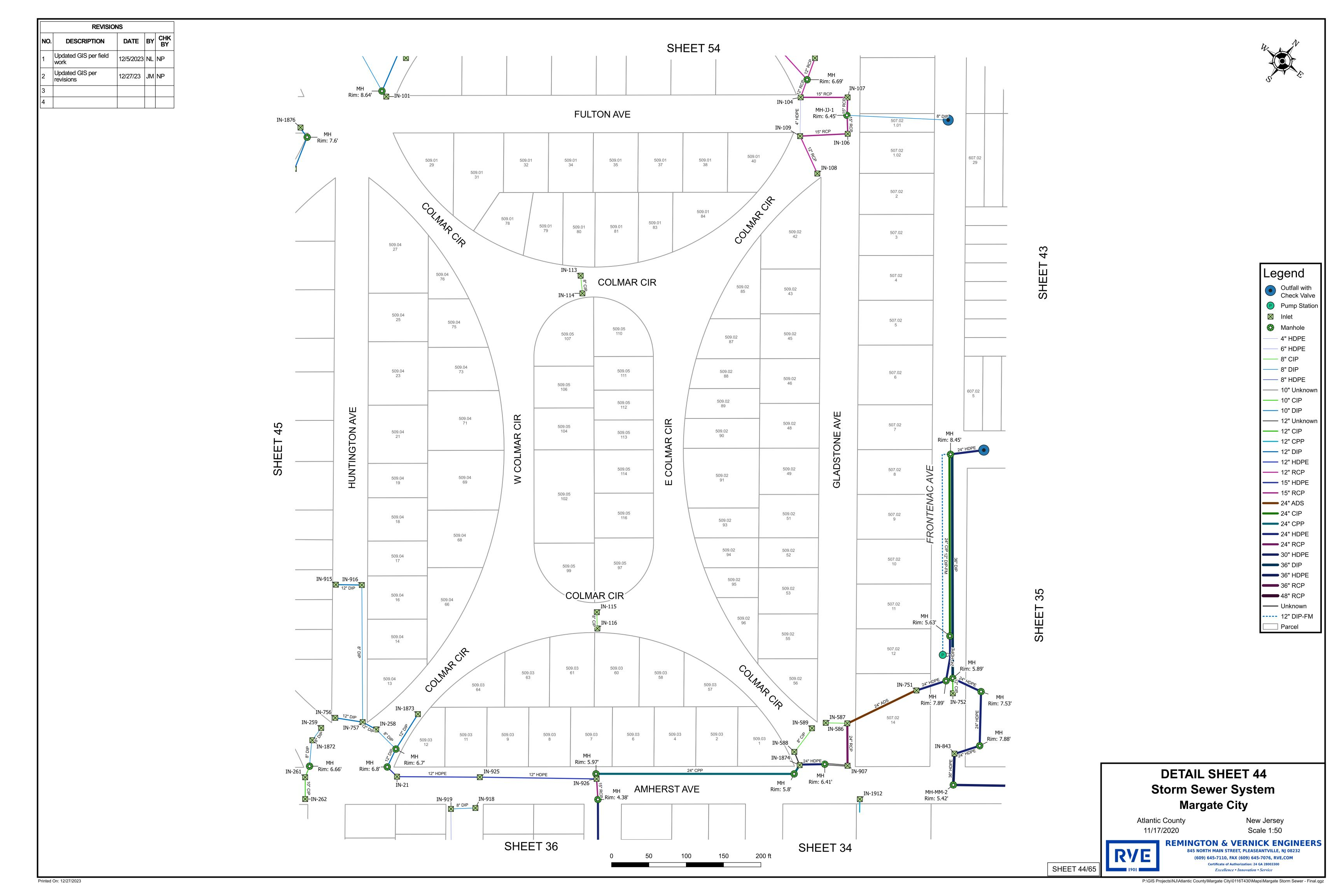
IN-500 IN-499

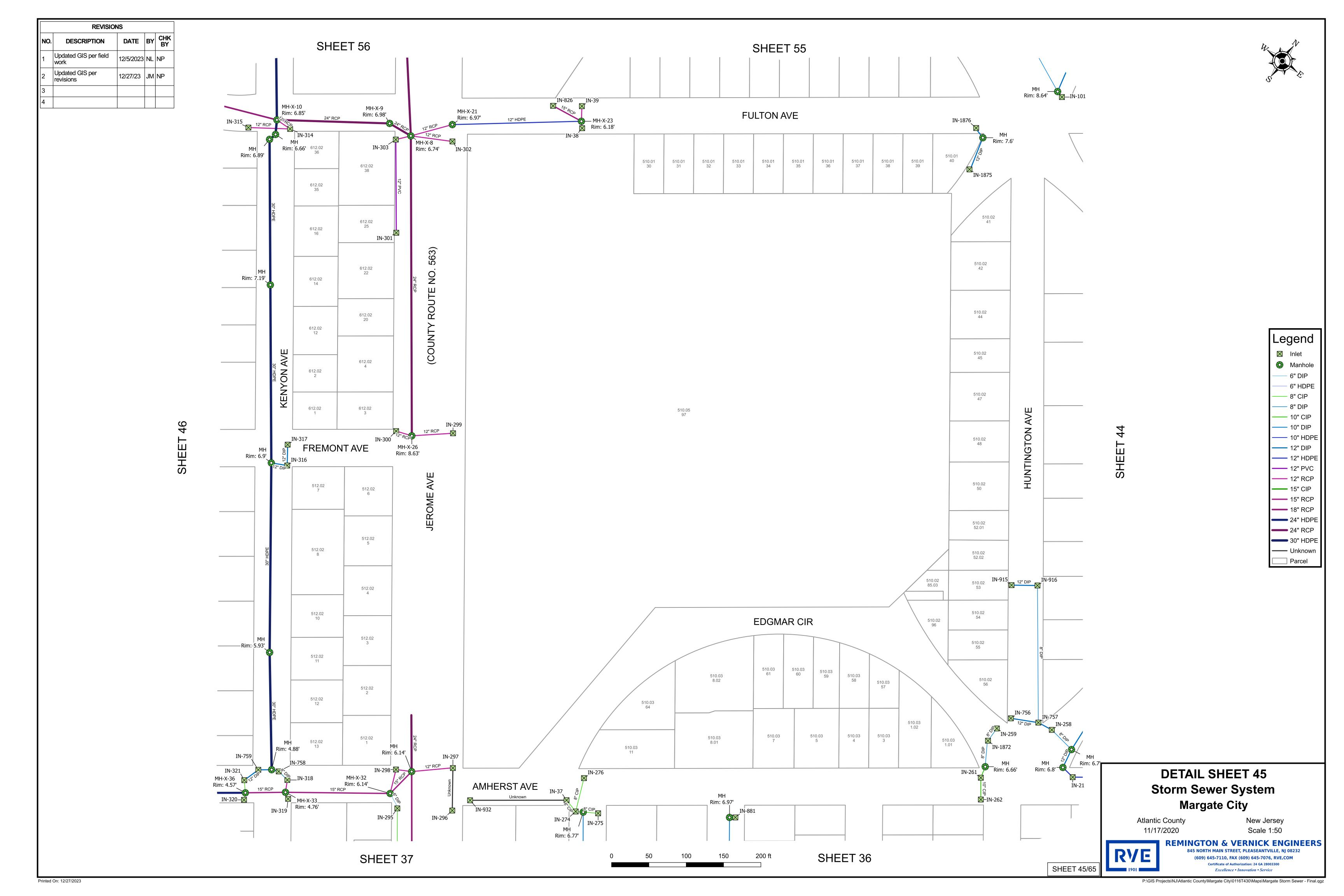
Rim: 3.38'

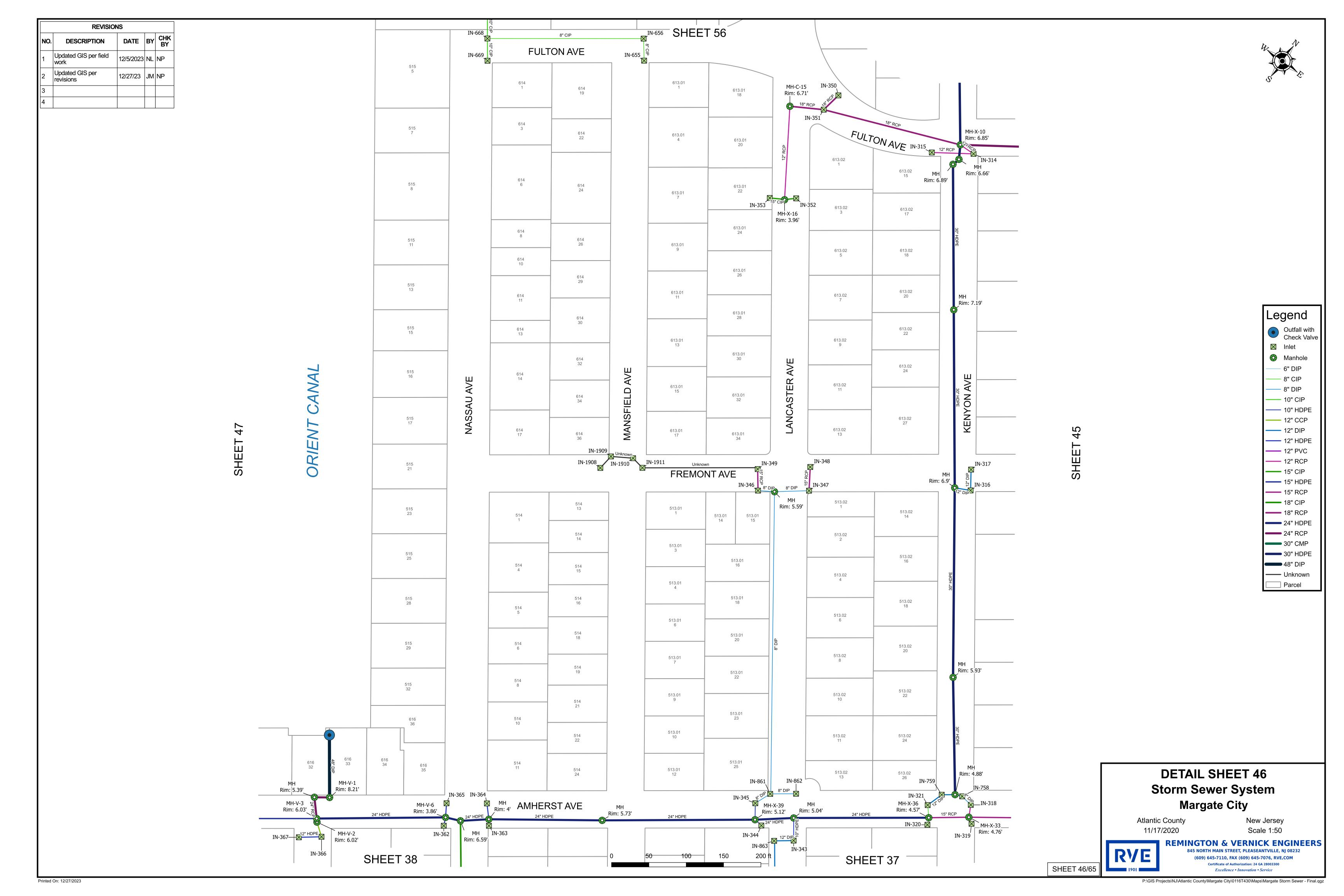
REMINGTON & VERNICK ENGINEERS
845 NORTH MAIN STREET, PLEASEANTVILLE, NJ 08232
(609) 645-7110, FAX (609) 645-7076, RVE.COM
Certificate of Authorization: 24 6A 28003300

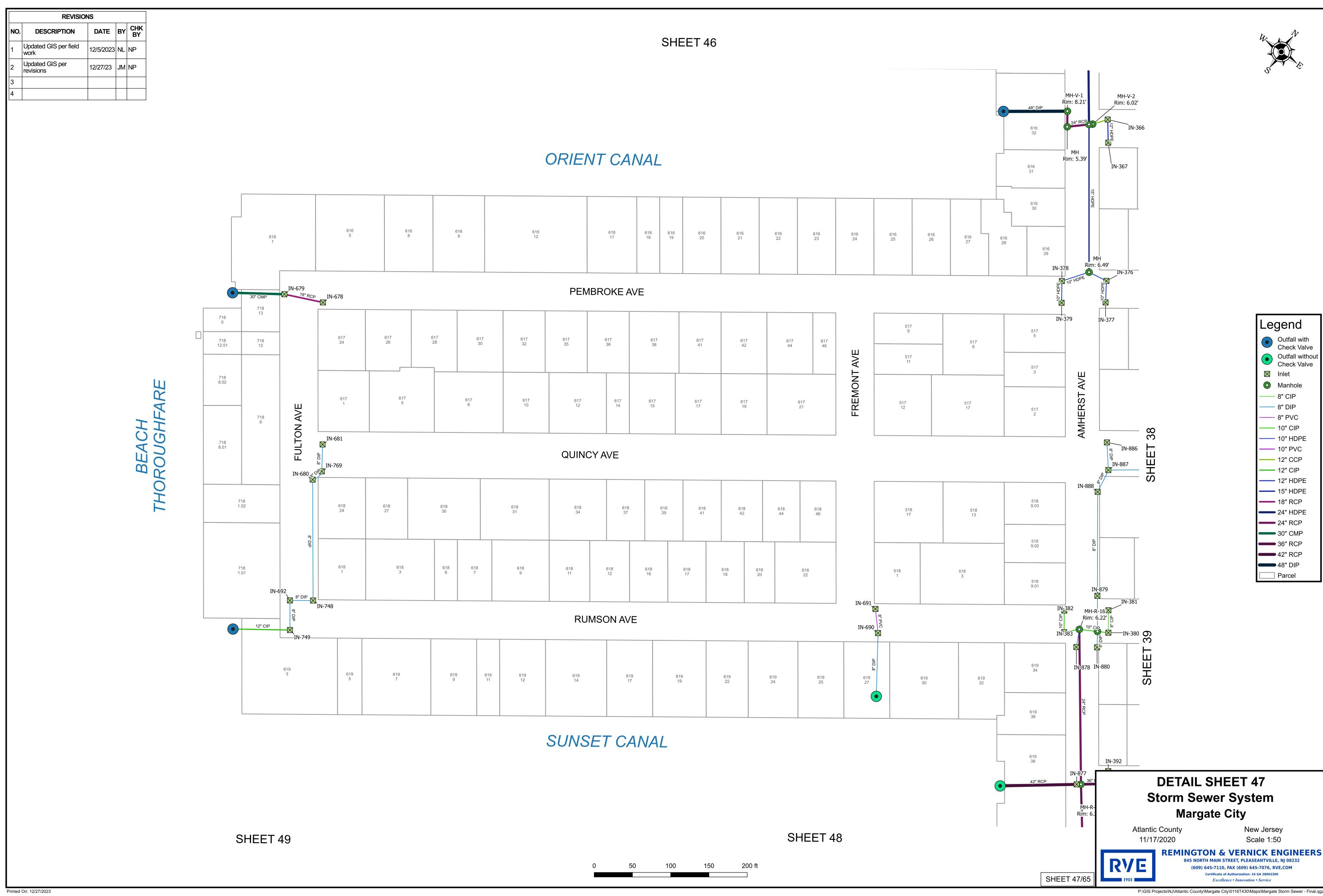


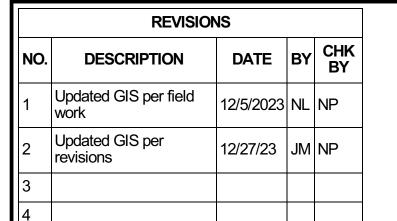














Outfall with Check Valve

Outfall without Check Valve

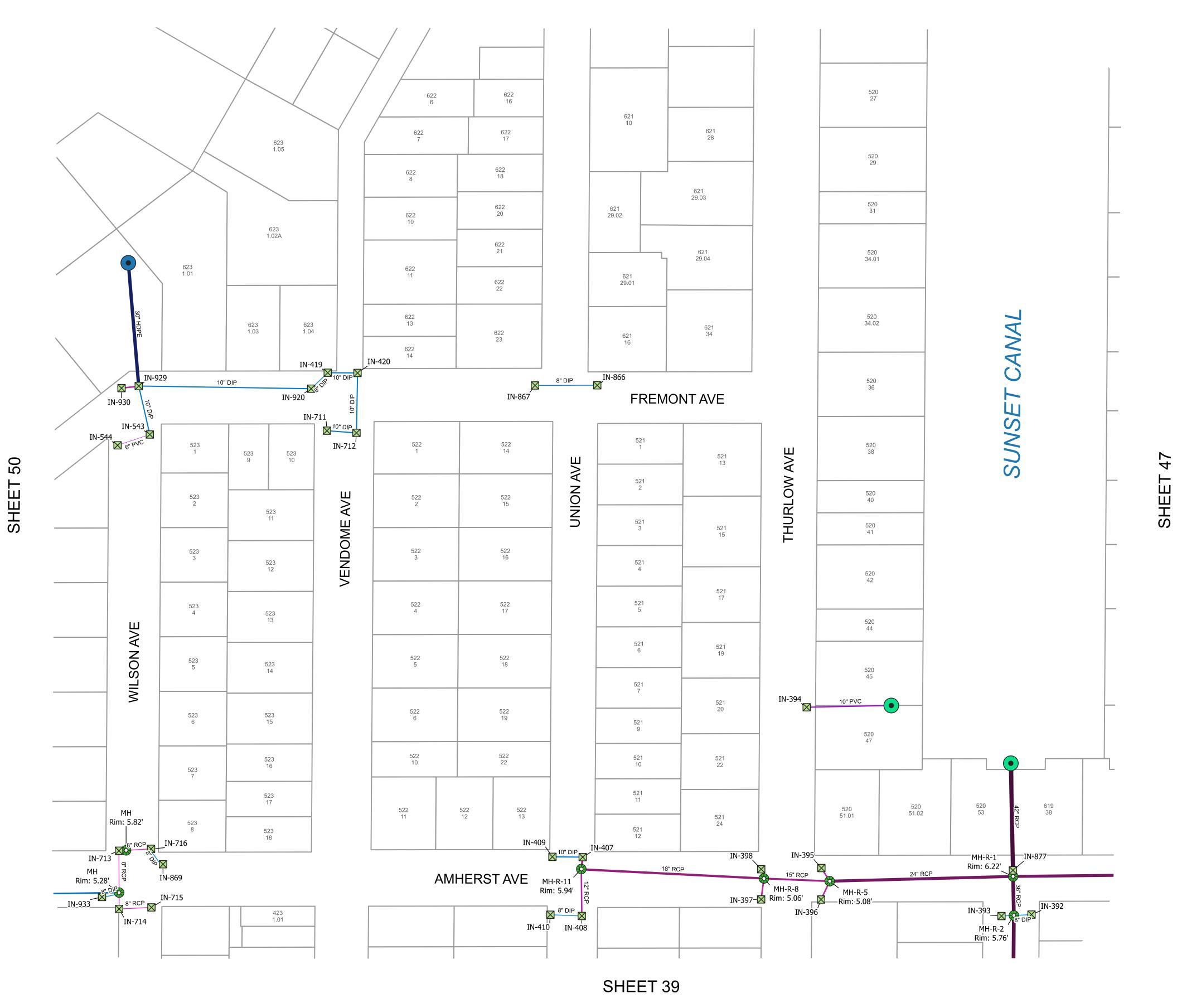
Manhole Manhole

- 6" PVC

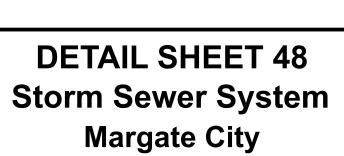
____ 15" HDPE

___ Municipal
Boundary





200 ft



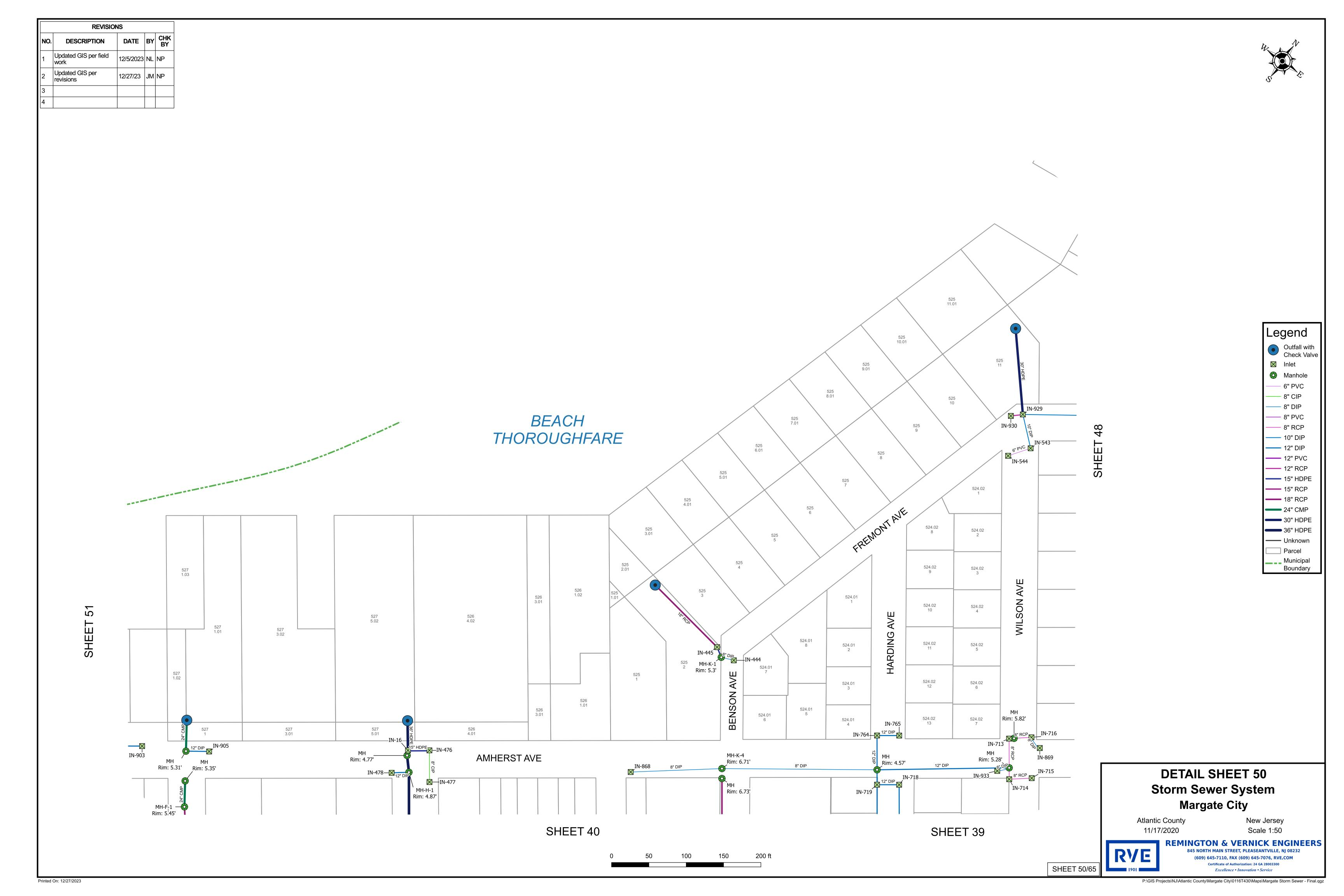
Atlantic County 11/17/2020

New Jersey Scale 1:50



SHEET 48/65



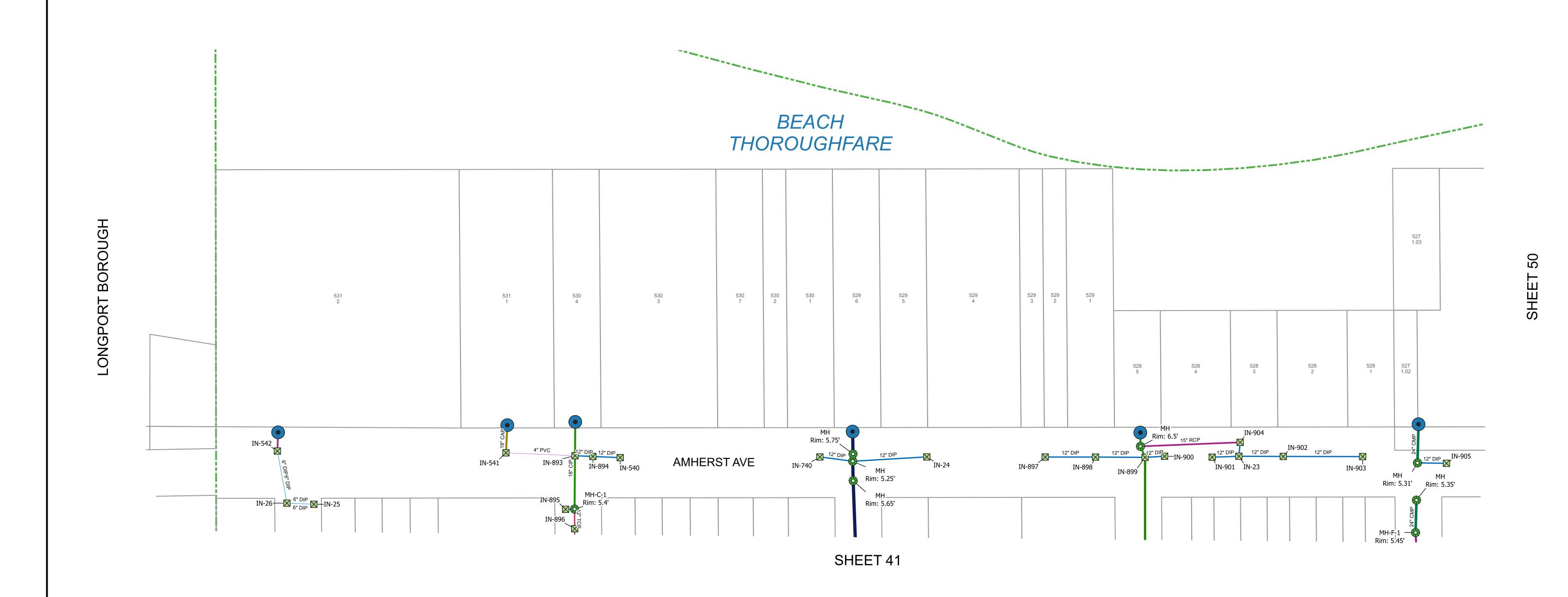


REVISIONS					
NO.	DESCRIPTION	DATE	BY	CHK BY	
1	Updated GIS per field work	12/5/2023	NL	NP	
2	Updated GIS per revisions	12/27/23	JM	NP	
3					
1					



Manhole

Parcel
Municipal
Boundary



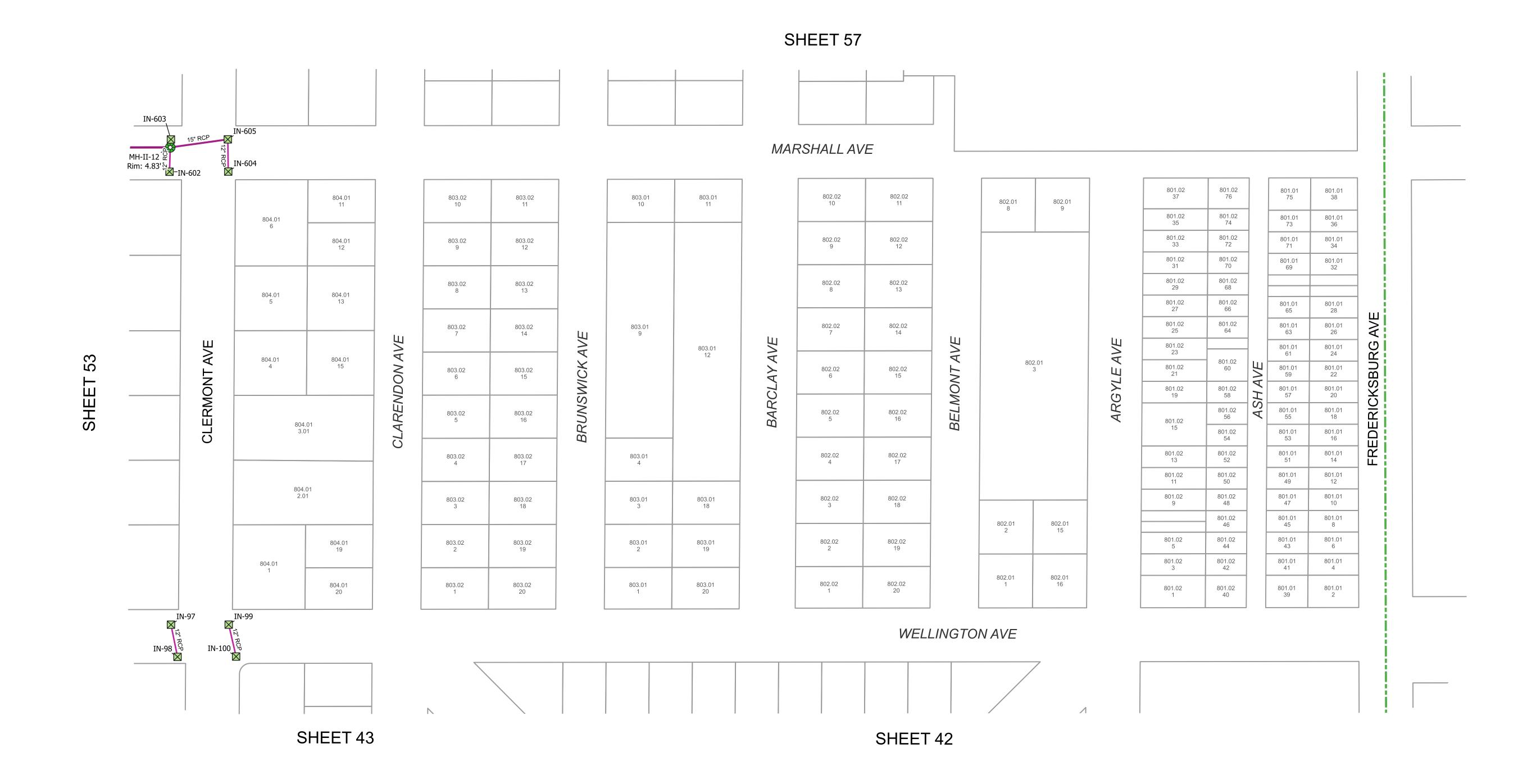
200 ft

DETAIL SHEET 51
Storm Sewer System
Margate City

Atlantic County 11/17/2020 New Jersey Scale 1:50







200 ft

YON NUN NO L TO

Legend

Inlet

Manhole

12" RCP

15" HDPE

15" RCP

18" RCP

24" RCP

Parcel

Municipal
Boundary

DETAIL SHEET 52 Storm Sewer System Margate City

Atlantic County 11/17/2020 New Jersey Scale 1:50



REVISIONS					
NO.	DESCRIPTION	DATE	BY	CHK BY	
1	Updated GIS per field work	12/5/2023	NL	NP	
2	Updated GIS per revisions	12/27/23	JM	NP	
3					
1					



Manhole

----- 8" TCP

—— 12" RCP

____ 15" RCP

—— 18" RCP

24" RCP

Parcel

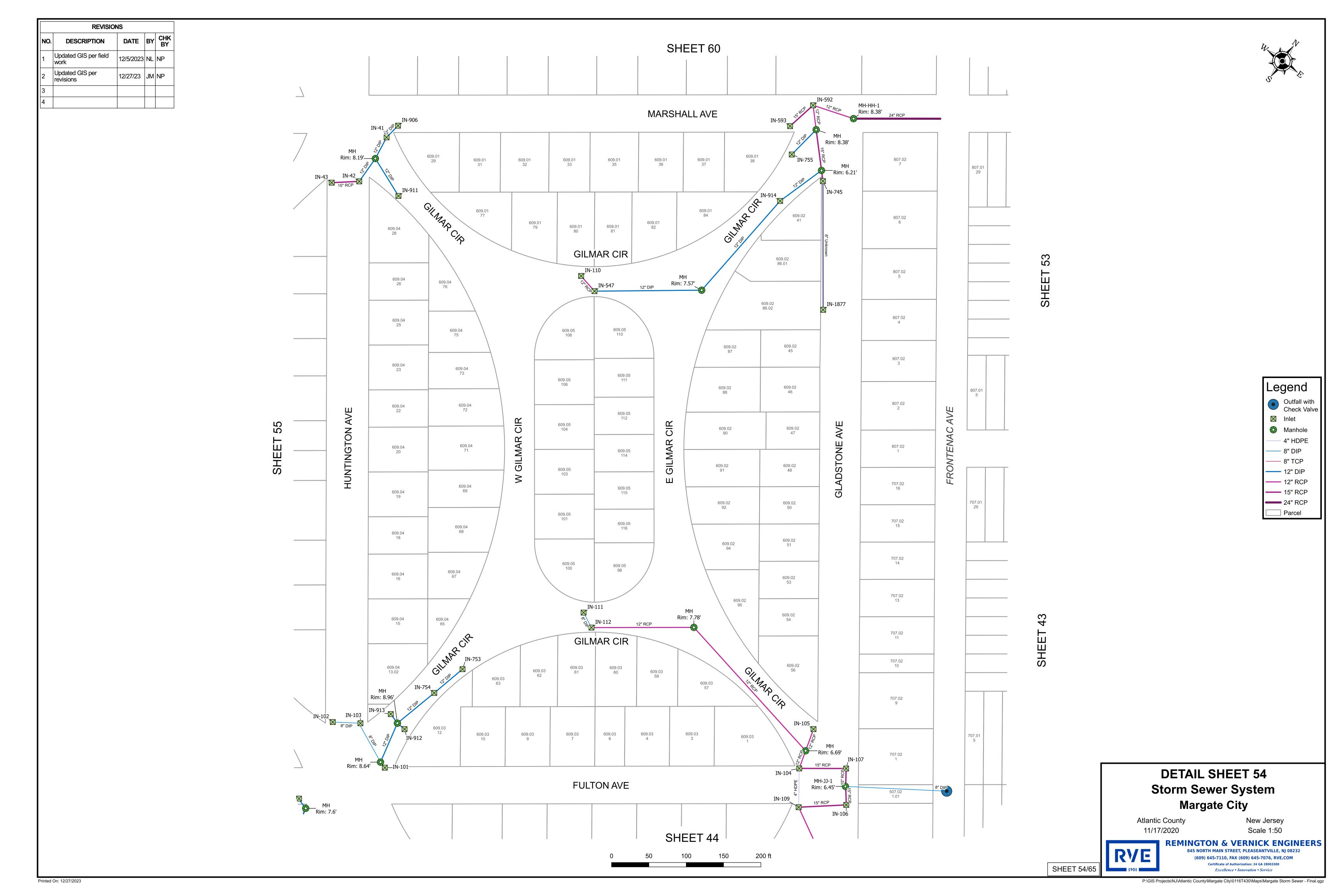


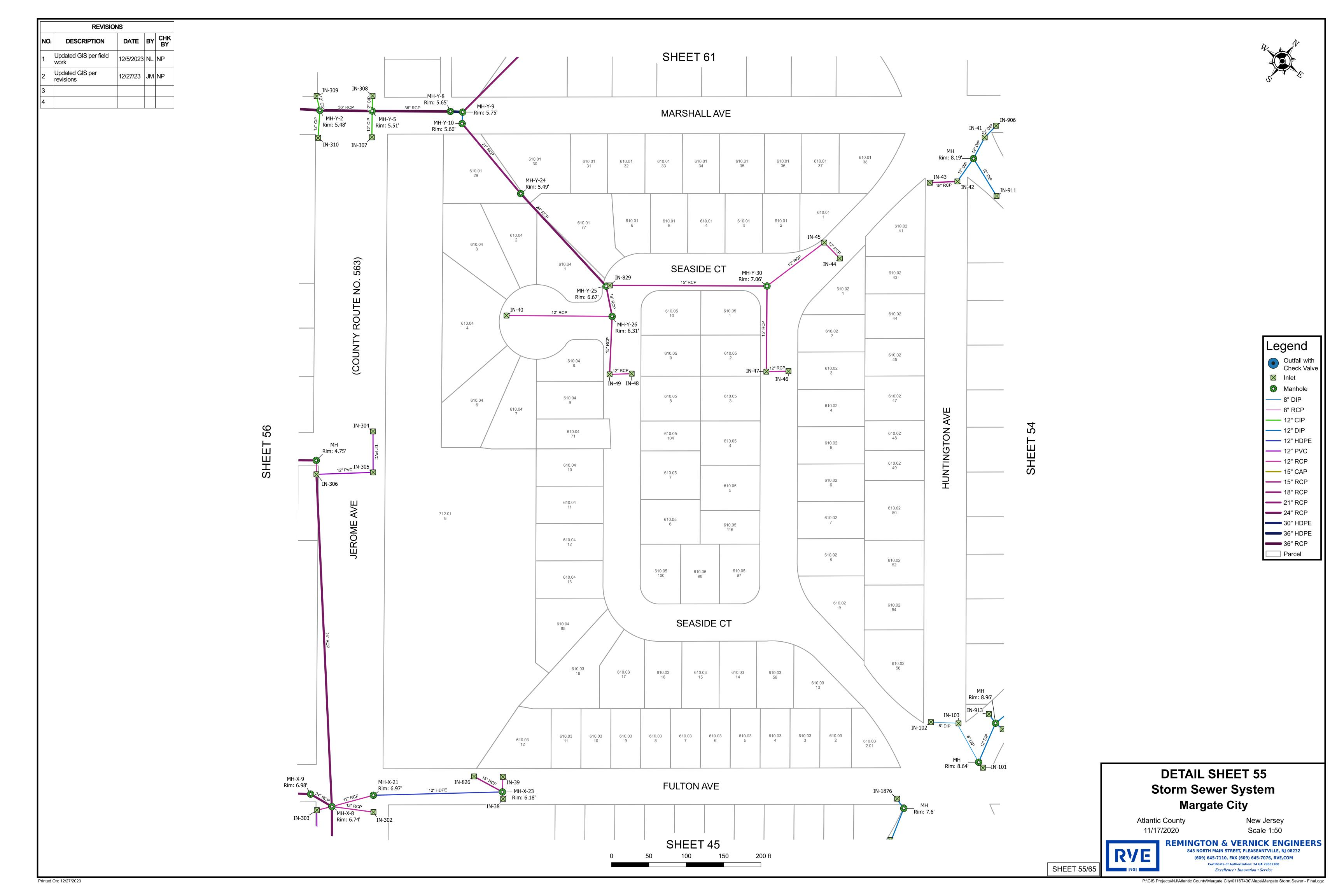
200 ft

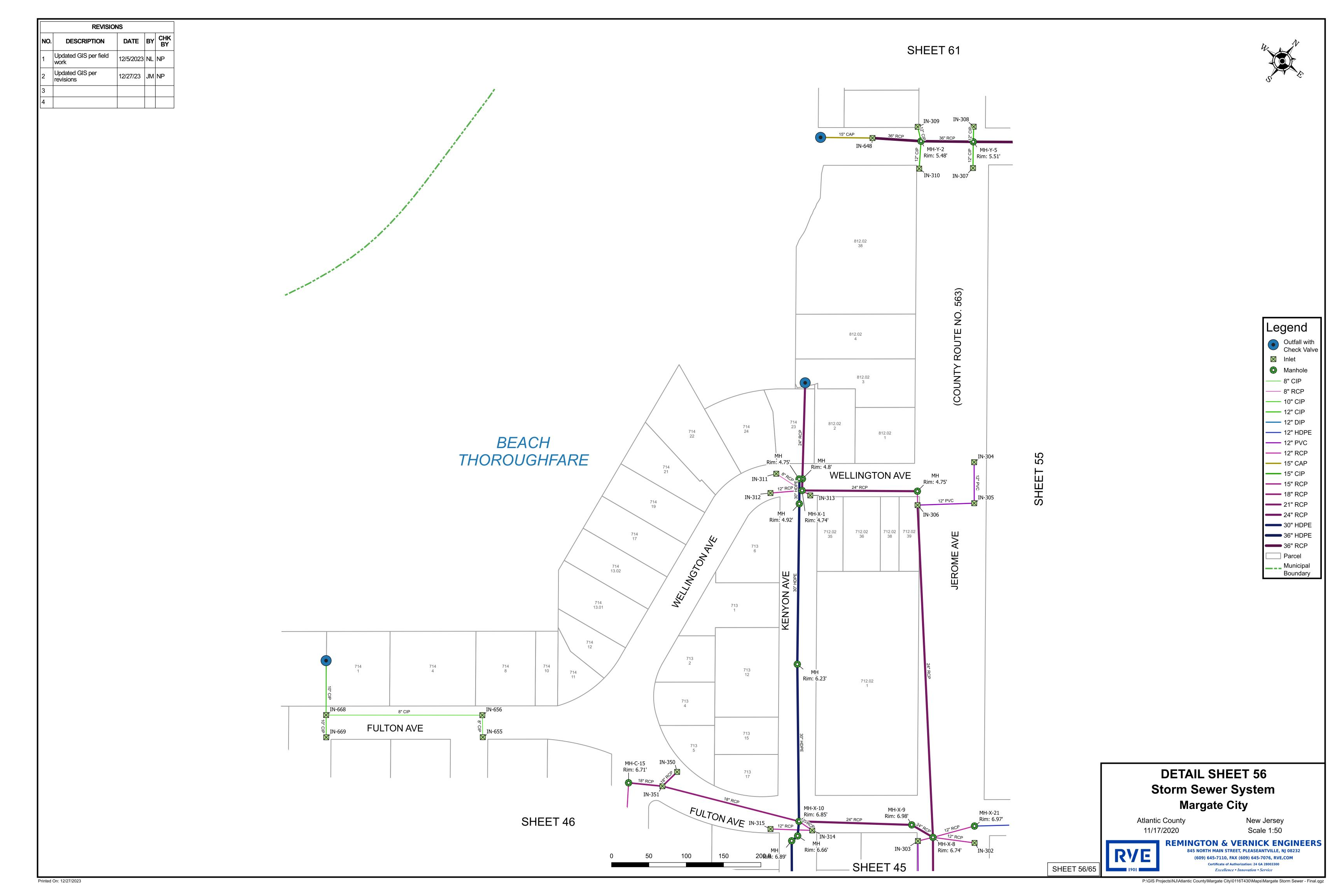
DETAIL SHEET 53
Storm Sewer System
Margate City

Atlantic County 11/17/2020 New Jersey Scale 1:50











Manhole

---- 6" CPP

---- 8" DIP

----- 8" HDPE

— 12" CPP

— Unknown

___ Parcel

Municipal
Boundary



CITY OF VENTNOF

DETAIL SHEET 57
Storm Sewer System
Margate City

Atlantic County 11/17/2020 New Jersey Scale 1:50



SHEET 57/65

REMINGTON & VERNICK ENGINEERS
845 NORTH MAIN STREET, PLEASEANTVILLE, NJ 08232
(609) 645-7110, FAX (609) 645-7076, RVE.COM
Certificate of Authorization: 24 GA 28003300

SHEET 52

REVISIONS					
NO.	DESCRIPTION	DATE	BY	CHK BY	
1	Updated GIS per field work	12/5/2023	NL	NP	
2	Updated GIS per revisions	12/27/23	JM	NP	
3					
1					

Printed On: 12/27/2023



Legend

Manhole

--- 6" CPP

---- 8" HDPE

12" CMP
12" CPP

____ 15" RCP

24" RCP

36" RCP

Unknown
Parcel



200 ft

DETAIL SHEET 58
Storm Sewer System
Margate City

Atlantic County 11/17/2020 New Jersey Scale 1:50



	REVISIONS				
NO.	DESCRIPTION	DATE	BY	CHK BY	
1	Updated GIS per field work	12/5/2023	NL	NP	
2	Updated GIS per revisions	12/27/23	JM	NP	
3					
1					

S



Legend

Outfall with Check Valve

Outfall without Check Valve

Manhole

6" CPP

— 8" HDPE

--- 12" CMP

---- 12" RCP

—— 15" RCP

— Unknown

Parcel

— 12" CIP

SHEET 64



SHEET 58

DETAIL SHEET 59 Storm Sewer System Margate City

Atlantic County 11/17/2020 New Jersey Scale 1:50



REMINGTON & VERNICK ENGINEERS

845 NORTH MAIN STREET, PLEASEANTVILLE, NJ 08232

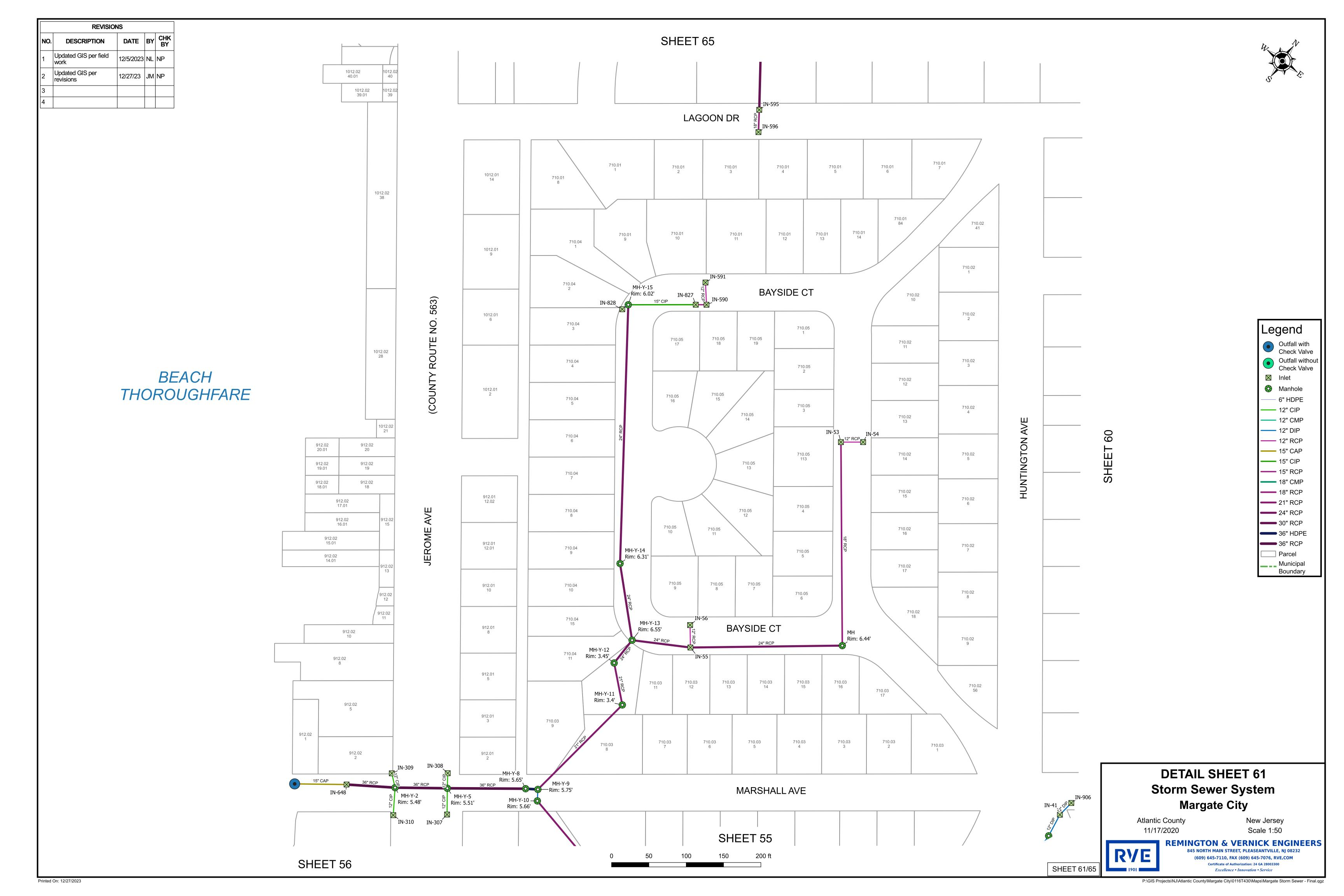
(609) 645-7110, FAX (609) 645-7076, RVE.COM

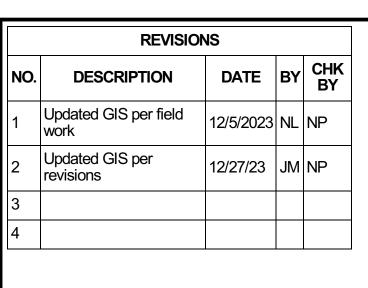
Certificate of Authorization: 24 GA 28003300

Excellence • Innovation • Service

200 ft









Outfall with Check Valve

Manhole

— 8" HDPE

— Unknown

__ Parcel

Boundary

___ Municipal



200 ft

DETAIL SHEET 62 Storm Sewer System

> New Jersey Scale 1:50



SHEET 62/65

	REVISIONS				
NO.	DESCRIPTION	DATE	BY	CHK BY	
1	Updated GIS per field work	12/5/2023	NL	NP	
2	Updated GIS per revisions	12/27/23	JM	NP	
3					
4					



Outfall with Check Valve

Outfall without Check Valve

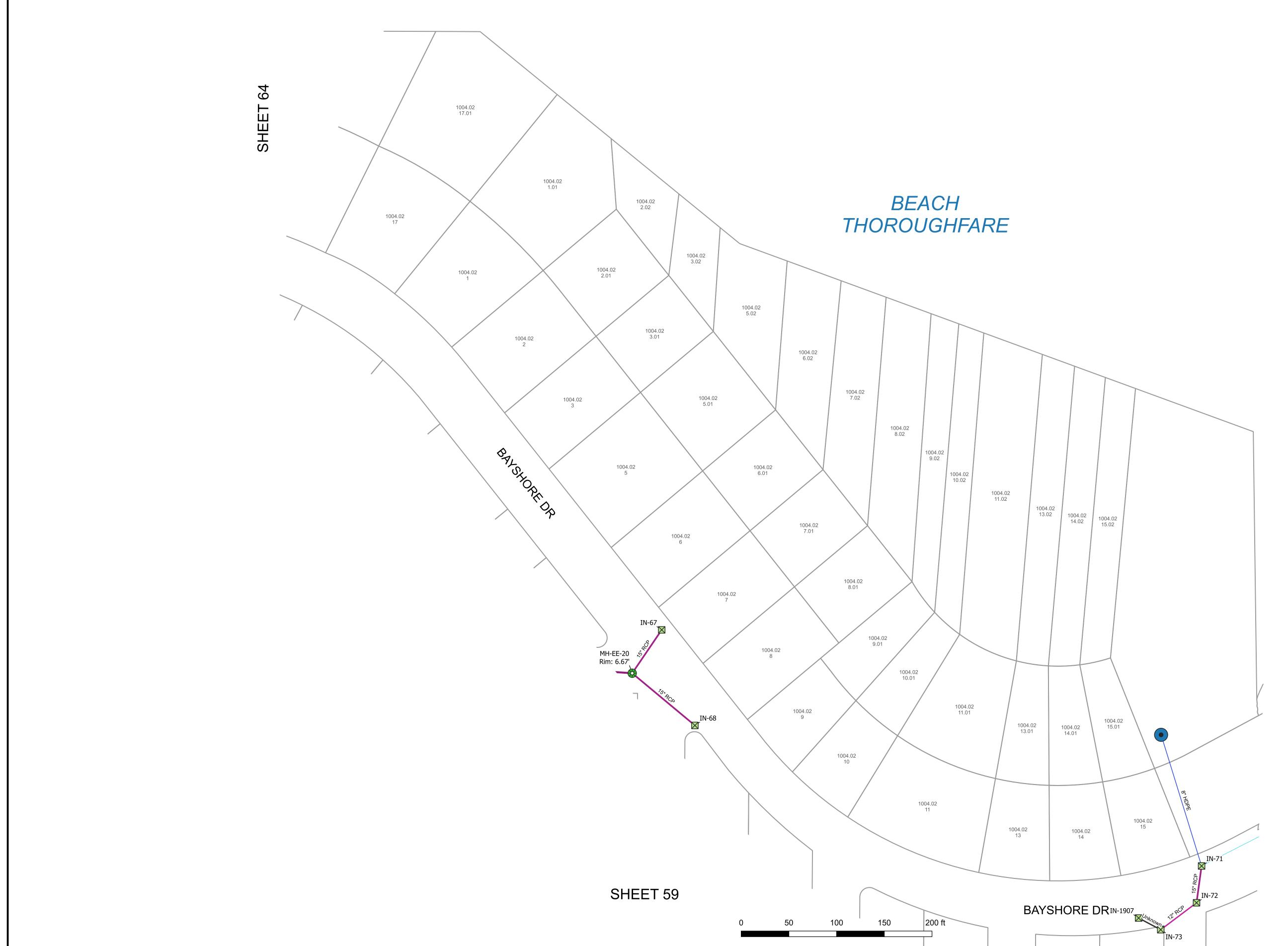
Manhole

6" CPP

____ 15" RCP

— Unknown

Parcel



DETAIL SHEET 63

Storm Sewer System
Margate City

Atlantic County 11/17/2020 New Jersey Scale 1:50



SHEET 63/65

REVISIONS NO. DESCRIPTION DATE BY CHK BY 1 Updated GIS per field work 12/5/2023 NL NP 2 Updated GIS per revisions 12/27/23 JM NP 3 4		
1200 12.01	BEACH THOROUGHFARE SEA CH THO	Legend Outfall without Check Valve Inlet Manhole 6" HDPE 12" CIP 12" CMP 12" RCP 15" RCP 15" RCP 18" RCP 21" RCP
	BAYSHORE LAGOON BAYSHORE LAGOON	30" CMP 36" RCP 60" RCP Parcel Municipal Boundary
7	1200 1200 1200 1200 1200 1200 1200 1200	
Printed On: 12/27/2023	0 50 100 150 200 ft SHEET 64/65 SHEET 64/65	System

