U.S. DEPARTMENT OF HOMELAND SECURITY Federal Emergency Management Agency National Flood Insurance Program

OMB No. 1660-0008 Expiration Date: November 30, 2018

ELEVATION CERTIFICATE

Important: Follow the instructions on pages 1-9.

2.44	2 good	5	11
	13	121	2

Copy all pages of this	Elevation Ce	rtificate and all attachm	ents fo	r (1) community offic	cial, (2) insurance ag	gent/company	y, and (3) building owner.
	SECTION A – PROPERTY INFORMATION				FOR INSURANCE COMPANY USE		
A1. Building Owner's Name VENNERA					Policy Numb	Jer:	
A2. Building Street Box No. 7406 FREMONT A		cluding Apt., Unit, Suite	, and/c	or Bldg. No.) or P.O.	Route and	Company N	AIC Number:
City MARGATE		- 17 - 17		State New Jersey		ZIP Code 08402	
A3. Property Desc BLOCK 501.02 L		nd Block Numbers, Tax	Parce	l Number, Legal De	scription, etc.)		
A4. Building Use (e	e.g., Residen	tial, Non-Residential, A	ddition	, Accessory, etc.)	RESIDENTIAL		
A5. Latitude/Longit	ude: Lat. <u>3</u>	39 20' 18" L	_ong7	74 29' 52"	Horizontal Datum	1: 🗌 NAD 1	927 🗙 NAD 1983
A6. Attach at least	2 photograph	ns of the building if the	Certific	cate is being used to	o obtain flood insura	ance.	
A7. Building Diagra	m Number	8					
A8. For a building v	with a crawlsp	pace or enclosure(s):					
a) Square foot	age of crawls	space or enclosure(s)		970.7 sq ft			
b) Number of p	permanent flo	ood openings in the crav	wlspac	e or enclosure(s) w	ithin 1.0 foot above	adjacent gra	de4
c) Total net are	c) Total net area of flood openings in A8.b						
d) Engineered	flood opening	gs? 🗙 Yes 🗌 No)				
A9. For a building w	vith an attach	ed garage:					
a) Square foot	age of attach	ed garage <u>N/A</u>		sq ft			
		ood openings in the atta			ot above adjacent g	arade N/	A
d) Engineered				-			
u) Engineereu	1000 opening	gs? 🗌 Yes 🗌 No)				
	SE	CTION B - FLOOD IN	ISURA	NCE RATE MAP	(FIRM) INFORMA	TION	
B1. NFIP Communi MARGA	ty Name & Co TE 345304	ommunity Number		B2. County Name ATLANTIC			B3. State New Jersey
B4. Map/Panel Number	B5. Suffix	B6. FIRM Index Date	E1	IRM Panel ffective/ evised Date	B8. Flood Zone(s)	(Zon	e Flood Elevation(s) le AO, use Base d Depth)
345304/0001	С	07/21/1974	100000000000000000000000000000000000000	3/1983	A-8	10.00	
		Base Flood Elevation (E	10400 - 1000			B9:	
B11. Indicate eleva	tion datum us	sed for BFE in Item B9:	X N	GVD 1929 🗌 NA	.VD 1988 🗌 Oth	her/Source: _	
B12. Is the building	located in a	Coastal Barrier Resour	rces Sy	ystem (CBRS) area	or Otherwise Prote	cted Area (O	PA)? 🗌 Yes 🖂 No
Designation D	ate:		BRS	Ο ΟΡΑ			

ELEVATION CERTIFICATE	OMB No. 1660-0008 Expiration Date: November 30, 2018		
IMPORTANT: In these spaces, copy the	FOR INSURANCE COMPANY USE		
Building Street Address (including Apt., Ur 7406 FREMONT AVENUE	nit, Suite, and/or Bldg. No.) or P.O. R	Route and Box No.	Policy Number:
City MARGATE	1990 Welderde Offi	IP Code 8402	Company NAIC Number
SECTION C -	BUILDING ELEVATION INFORM	ATION (SURVEY R	EQUIRED)
C2. Elevations – Zones A1–A30, AE, AF Complete Items C2.a–h below accor	equired when construction of the bui	BFE), AR, AR/A, AR	
Benchmark Utilized: <u>RM-3</u>		m: NGVD 1929	
Indicate elevation datum used for the X NGVD 1929 NAVD 19 Datum used for building elevations n	988 Other/Source:		Check the measurement used.
a) Top of bottom floor (including bas	sement, crawlspace, or enclosure flo	or) 8.32	X feet T meters
b) Top of the next higher floor	,	* 12 55	X feet neters
c) Bottom of the lowest horizontal st	ructural member (V Zones only)	N/A	X feet meters
d) Attached garage (top of slab)		N/A	X feet meters
 e) Lowest elevation of machinery or (Describe type of equipment and 	equipment servicing the building location in Comments)	······································	X feet meters
f) Lowest adjacent (finished) grade	next to building (LAG)	<u> </u>	X feet T meters
g) Highest adjacent (finished) grade	next to building (HAG)	<u> </u>	X feet meters
 h) Lowest adjacent grade at lowest e structural support 	elevation of deck or stairs, including	7. <u>98</u>	X feet meters
SECTION D -	- SURVEYOR, ENGINEER, OR AF	RCHITECT CERTIF	ICATION
This certification is to be signed and seale I certify that the information on this Certific statement may be punishable by fine or in	cate represents my best efforts to int	terpret the data availa	I law to certify elevation information. Able. I understand that any false
Were latitude and longitude in Section A p	provided by a licensed land surveyor	? 🛛 Yes 🗌 No	X Check here if attachments.
Certifier's Name DANIEL J. PONZIO, SR.	License Number GS37603	8	
Title LAND SURVEYOR			
Company Name ARTHUR W. PONZIO CO. & ASSOC., IN	Place Seal Here		
Address 400 NORTH DOVER AVENUE			
City ATLANTIC CITY	State New Jersey	ZIP Code 08401	
Signature MM	Date 02/09/2017	Telephone (609) 344-8194	-
Copy all pages of this Elevation Certificate a	ind all attachments for (1) community	official, (2) insurance a	agent/company, and (3) building owner.
Comments (including type of equipment a	Id location, per C2(e), if applicable)	9	
PROJECT #32357 * LOW FLOOR EL	EV = 8.67' A/C UNIT ELEV = 21.	24' AMERICAN FL	OOD VENT MODEL FV-1

ELEVATION CERTIFICATE				OMB No. 16 Expiration D	60-0008 ate: November 30, 2018
IMPORTANT: In these spaces, copy the corre	esponding information	from Section A		FOR INSU	RANCE COMPANY USE
Building Street Address (including Apt., Unit, Su 7406 FREMONT AVENUE	ite, and/or Bldg. No.) or	P.O. Route and	Box No.	Policy Num	ber:
City MARGATE	State New Jersey	ZIP Code 08402		Company N	AIC Number
	NG ELEVATION INFO R ZONE AO AND ZONI			REQUIRED)
For Zones AO and A (without BFE), complete Ito complete Sections A, B,and C. For Items E1–E4 enter meters.					
E1. Provide elevation information for the followi the highest adjacent grade (HAG) and the Ia) Top of bottom floor (including basement	owest adjacent grade (L	oriate boxes to s AG).	show whethe	the elevatio	n is above or below
crawlspace, or enclosure) is b) Top of bottom floor (including basement		fe	et 🗌 meter	s 🗌 above	e or 🗌 below the HAG.
crawlspace, or enclosure) is E2. For Building Diagrams 6–9 with permanent	flood openings provided		et meter	_	e or \Box below the LAG.
the next higher floor (elevation C2.b in the diagrams) of the building is			et 🗌 meter	_	e or \square below the HAG.
E3. Attached garage (top of slab) is	2	fe	et 🗌 meter	s 🗌 above	e or 🗌 below the HAG.
E4. Top of platform of machinery and/or equipm servicing the building is	nent	fee	et 🗌 meter	s 🗌 above	e or 🗌 below the HAG.
E5. Zone AO only: If no flood depth number is a floodplain management ordinance?					n the community's ormation in Section G.
SECTION F - PROPERT	Y OWNER (OR OWNER	R'S REPRESEN	TATIVE) CE	RTIFICATIO	N
The property owner or owner's authorized repre- community-issued BFE) or Zone AO must sign h	nere. The statements in S	Sections A, B, Sections A, B, a	and E for Zo nd E are corr	ne A (withou rect to the be	t a FEMA-issued or st of my knowledge.
Property Owner or Owner's Authorized Represe	ntative's Name				
Address	C	lity	Sta	ate	ZIP Code
Signature	C	Date	Tel	ephone	
Comments					
					ж —

ELEVATION CERTIFICATE				OMB No. 1 Expiration [560-0008 Date: November 30, 2018
IMPORTANT: In these spaces, copy the corr	esponding information	from Section A.		FOR INSU	RANCE COMPANY USE
Building Street Address (including Apt., Unit, S 7406 FREMONT AVENUE	uite, and/or Bldg. No.) or	P.O. Route and Bo	ox No.	Policy Num	
City MARGATE	State New Jersey	ZIP Code 08402	20	Company I	NAIC Number
SECTIO	ON G - COMMUNITY IN	FORMATION (OPT	IONAL)		
The local official who is authorized by law or or Sections A, B, C (or E), and G of this Elevation used in Items G8–G10. In Puerto Rico only, en	e Certificate. Complete the ter meters.	e applicable item(s)	and sign	below. Che	ck the measurement
G1. The information in Section C was tak engineer, or architect who is authoriz data in the Comments area below.)	en from other documenta ed by law to certify eleva	ation that has been tion information. (Ir	signed ar idicate the	nd sealed by e source and	a licensed surveyor, date of the elevation
G2. A community official completed Section or Zone AO.	on E for a building locate	d in Zone A (withou	ut a FEMA	A-issued or c	ommunity-issued BFE)
G3. The following information (Items G4–	G10) is provided for com	munity floodplain m	anageme	ent purposes	
G4. Permit Number	G5. Date Permit Issued	ł		ate Certifica ompliance/C	te of occupancy Issued
G7. This permit has been issued for:] New Construction 🗌 S	Substantial Improve	ment		
G8. Elevation of as-built lowest floor (including of the building:			🗌 feet	meters	Datum
G9. BFE or (in Zone AO) depth of flooding at t	he building site:		🗌 feet	meters	Datum
G10. Community's design flood elevation:			🗌 feet	meters	Datum
Local Official's Name		Title	2 2		
Community Name		Telephone		11 H	2 2 2
Signature		Date		20	
Comments (including type of equipment and loc	ation, per C2(e), if applic	able)			
	11 4 75				
					: в v
	12 - 10 12 - 10 12				
				Che	eck here if attachments.

ELEVATION CERTIFICATE

BUILDING PHOTOGRAPHS

See Instructions for Item A6.

OMB No. 1660-0008 Expiration Date: November 30, 2018

IMPORTANT: In these spaces, copy the corre	FOR INSURANCE COMPANY USE		
Building Street Address (including Apt., Unit, St 7406 FREMONT AVENUE	Policy Number:		
7400 FREMONT AVENUE			
City	State	ZIP Code	Company NAIC Number
MARGATE	New Jersey	08402	

If using the Elevation Certificate to obtain NFIP flood insurance, affix at least 2 building photographs below according to the instructions for Item A6. Identify all photographs with date taken; "Front View" and "Rear View"; and, if required, "Right Side View" and "Left Side View." When applicable, photographs must show the foundation with representative examples of the flood openings or vents, as indicated in Section A8. If submitting more photographs than will fit on this page, use the Continuation Page.



Photo One Caption




Photo Two Caption

ELEVATION CERTIFICATE

BUILDING PHOTOGRAPHS

Continuation Page

OMB No. 1660-0008 Expiration Date: November 30, 2018

IMPORTANT: In these spaces, co	FOR INSURANCE COMPANY USE		
Building Street Address (including 7406 FREMONT AVENUE	Apt., Unit, Suite, and/or Bldg. No.) or	P.O. Route and Box No.	Policy Number:
City	State	ZIP Code	Company NAIC Number
MARGATE	New Jersey	08402	a solo interesting and the second sec

If submitting more photographs than will fit on the preceding page, affix the additional photographs below. Identify all photographs with: date taken; "Front View" and "Rear View"; and, if required, "Right Side View" and "Left Side View." When applicable, photographs must show the foundation with representative examples of the flood openings or vents, as indicated in Section A8.




Photo One Caption




Photo Two Caption